Overall Site Context

Cass Henry Historic District



Figure #01: Exterior, 2467 and 2447 Cass, Looking West. 10/28/20.



Figure #02: Exterior, Henry Street streetscape, Looking West. 10/28/20.



Figure #03: Exterior, Henry Street streetscape, Looking East. 10/28/20.



Figure #04: Exterior, View from W Fisher Service Drive, Looking Northeast. 10/28/20.



Figure #05: Exterior, Grassy area flanked by 439 Henry, 427 Henry, 2467 Cass, and 2447 Cass, Looking North. 10/28/20.




Figure #06: Exterior, Alley behind Henry Street buildings, Looking East. 10/28/20.




Figure #07: Exterior, Alley between 427 and 439 Henry, Looking South. 10/28/20.



Figure #08: Exterior, Alley between 427 and 439 Henry, Looking South. 10/28/20.



Cass Henry Historic District





Figure #01: Exterior, North and West Facades, Looking Southeast. 10/28/20



Figure #02: Exterior, North Façade, Looking South. 10/28/20



Figure #03: Exterior, North Façade, Looking Up. 10/28/20



Figure #04: Exterior, North Façade, Looking Down. 10/28/20



Figure #05: Exterior, North Façade, Looking Down. 10/28/20

City of Detroit – Historic District Commission



Figure #06: Exterior, West Façade, Looking East. 10/28/20



Figure #07: Exterior, West Façade, Looking Northeast. 10/28/20



Figure #08: Exterior, North Façade, Looking South. 10/28/20



Figure #09: Exterior, East Façade Pressed Tin Cornice Detail, Looking Up. 10/28/20



Figure #10: Exterior, East Façade Pressed Tin Cornice Detail, Looking Up. 10/28/20



Figure #11: Exterior, East Façade, Looking West. 10/28/20



Figure #12: Exterior, East Façade, Looking West. 10/28/20



Figure #13: Exterior, South Façade, Looking North. 10/28/20



Figure #14: Exterior, West and South Facades, Looking Northeast. 10/28/20



Figure #15: Exterior, South Façade, Looking Up. 10/28/20



Figure #16: Exterior, East Façade, Looking Northwest. 10/28/20




Figure #17: Exterior, South Façade, Looking Up. 10/28/20



Figure #18: Exterior, South Façade, Looking North. 10/28/20



Figure #19: Exterior, North and West Facades, Looking Southeast. 10/28/20