

CITY OF DETROIT PUBLIC ACTION PLAN FOR COMMUNITY DEVELOPMENT BLOCK GRANT DISASTER RECOVERY (CDBG-DR)



Julie Schneider, Director Housing and Revitalization Department Coleman A. Young Municipal Center 2 Woodward Avenue, Suite 908 Detroit, MI 48226 Prepared by: Housing and Revitalization Department
Action Plan Approved by HUD: April 6, 2023
Amendment #1: March 25, 2024



	Summary of Changes	4
ı.	Executive Summary	6
	Overview	6
	Disaster Specific Overview	6
	Summary	<u>c</u>
	Unmet Need and Proposed Allocation	10
Ш	. Unmet Needs Assessment	12
	Overview	12
	a. Housing Unmet Need	15
	Disaster Damage and Impacts Pre-Disaster Housing Conditions	15
	Single Family v. Multi-family Needs; Owner Occupied v. Tenant	17
	Public Housing and Affordable Housing	18
	Fair Housing, Civil Rights Data and Advancing Equity	19
	Homeless Shelters	20
	Public Services	21
	Income Demographics	21
	b. Infrastructure Unmet Need	24
	Disaster Damage and Impact – Infrastructure	24
	c. Economic Revitalization Unmet Needs	25
	Disaster Damager and Impact – Economic Revitalization	25
	d. Mitigation Only Activities	26
٧	. General Requirements	31
	a. Citizen Participation	31
	Outreach and Engagement	33
	Public Hearings	
	Complaints	34
	b. Public Website	35
	c. Amendments	35
	Substantial Amendment	36
	Non-Substantial Amendment	36
	d. Displacements of Persons and Other Entities	36
	e. Protection of People & Property	37
	Elevation Standards	37

	Flood Insurance Requirements	. 38
	Construction Standards	. 38
	Contractor Standards	. 38
	Preparedness, Mitigation, and Resiliency	. 39
	Broadband Infrastructure in Housing	. 40
	Cost Effectiveness	. 40
	Duplication of Benefits	. 40
V	Grantee Proposed Use of Funds	. 41
	Overview	. 41
	a. Program Budget	. 42
	Connection to Unmet Needs	. 42
	Leveraging Funds	. 43
	Program Partners	. 44
	Distribution of Funds	. 44
	Program Income	. 44
	Resale or Recapture	. 44
	b. Program Details	. 45
	Housing Program(s)	. 45
	Buyout Program(s)	. 47
	Infrastructure and Public Facilities Program(s)	
	Economic Revitalization Program(s)	. 49
	Public Services Program(s)	. 49
	Mitigation Program(s)	. 50
	Planning Activities	. 50

I. Summary of Changes

SUMMARY OF CHANGES

The first Substantial Amendment to the City of Detroit CDBG-DR Action Plan includes changes to the budget. This includes adding the unallocated \$10,000,000 balance from the initial allocation (Pub. L. 117-43), as well as a second allocation of \$37,637,000 from the continuing appropriation (Pub. L. 117-180) approved on September 30, 2022.

The proposed new changes are reflected in the narrative and budget and calls for additional funding to be added to:

- Administration
- Planning

There are additional projects added which are:

- Affordable Rental Housing Development Program
- Public Facilities Program Emergency Shelter Rehabilitation
- Infrastructure
- Mitigation

Summary of Action Plan Amendment Changes

Action Plan Amendment 1 makes the following changes to the City's Action Plan, in summary:

Sections	Updates, Additions, Deletion
Executive Summary –	Cited Federal Register Notice (FRN) FR-6368-N-01 to reflect the
Overview	additional \$37,637,000 in CDBG-DR funding.
	Incorporates unallocated \$10,000,000 balance from
	appropriation (Pub. L. 117-43)
Executive Summary-	Updated Narrative of Unmet need and Proposed Allocation
Unmet Need and	
Proposed Allocation	
Unmet Needs Assessment-	Updated Disaster Damage and Impact
Overview	
Unmet Needs Assessment –	Updated Housing Unmet Need and Disaster Damage and Impact
Housing Unmet Need	
Unmet Needs Assessment –	Updated Infrastructure Unmet Need and Disaster Damage and
Infrastructure Unmet Need	Impact

Grantee Proposed Use of Funds – Overview Grantee Proposed Use of Funds - Program Budget	Updated the Narrative of Grantee Proposed Use of Funds Overview 1. Added \$17,334,150 to Affordable Rental Housing Development Program 2. Added \$15,000,000 to Public Facilities Program 3. Added \$3,000,000 to Public Facilities Program Mitigation 4. Added \$9,421,000 to Infrastructure Mitigation 5. Added \$1,881,850 to Administrative 6. Added \$1,000,000 to Planning
Grantee Proposed Use of Funds - Connection to Unmet Needs Grantee Proposed Use of Funds Program Details	 Updated Connection to Unmet Needs Narrative Change Housing Activity name to Private Sewer Repair Program Pg. 45 Added Affordable Rental Housing Development Program Description Pg. 47 Updated Projective Infrastructure Project Pg.48 Added Public Facilities Program Project Description Pg.49 Updated Mitigation Activities Pg.50 Added Planning Project Descriptions Pg.50 Master Plan of Policies – Resiliency, Sustainability, Hazard Mitigation, and Disaster Recovery Extreme Weather and Adaptation Planning Critical Facilities Adaptation Pre-Development Plan Near East Side Jos. Campau Stormwater Study Fischer Relief Stormwater Study Meldrum Sewer Stormwater Study

II. Executive Summary

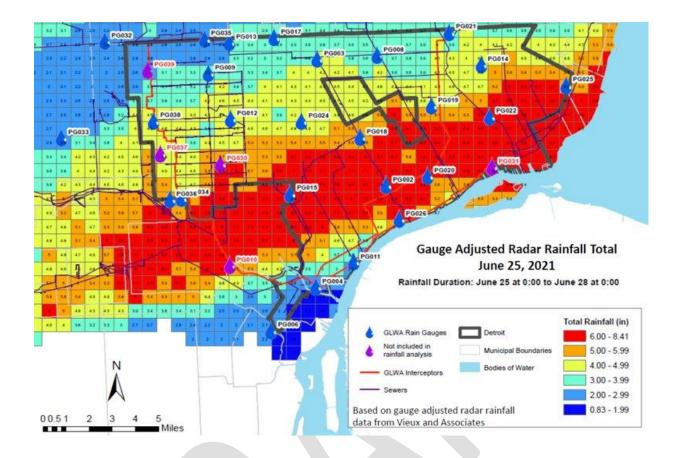
Overview

The U.S. Department of Housing and Urban Development (HUD) awarded the City of Detroit, Housing and Revitalization Department (HRD) \$95,228,000 in funding to support long-term recovery efforts following 2021 Presidential Major Disaster Declaration (federal disaster declaration FEMA #4607 - Michigan Severe Storms, Flooding and Tornadoes). These funds were allocated through the publication of the Federal Register, Vol. 87, No. 100, May 24, 2022, through the Disaster Relief Supplemental Appropriations Act Public Law 117-43. Community Development Block Grant- Disaster Recovery (CDBG-DR) funding is designed to address needs that remain after all other assistance has been exhausted. This plan details how funds will be allocated to address remaining unmet need in Detroit, Michigan.

To meet disaster recovery needs, the statutes making CDBG-DR funds available have imposed additional requirements and authorized HUD to modify the rules that apply to the annual CDBG program to enhance flexibility and allow for a quicker recovery. In March 2022, HUD allocated \$57,591,000 in CDBG-DR funds to the City of Detroit, Housing and Revitalization in response to 2021 Presidential Major Disaster Declaration (federal disaster declaration FEMA #4607 -Michigan Severe Storms, Flooding and Tornadoes), through the publication of the Federal Register, Vol. 87, No. 100, May 24, 2022. This allocation was made available through the Disaster Relief Supplemental Appropriations Act Public Law 117-43. In January 2023, HUD allocated another \$37,637,000 in CDBG-DR funds to the City of Detroit through The Continuing Appropriations Act, 2023 through (FRN) FR-6368-N-01 Public Law 117-1802 made on January 18, 2023 (These CDBG-DR funds are for necessary expenses for activities authorized under Title I of the Housing and Community Development Act of 1974 (42 United States Code [U.S.C.] 5301 et seq.)3 (HCDA) related to disaster relief, long-term recovery, restoration of infrastructure and housing, economic revitalization, and mitigation in the "most impacted and distressed" (MID) areas resulting from a qualifying major disaster in 2021. Based on review of the impacts from the eligible disasters, and estimates of unmet need, HUD has identified the entire City of Detroit as the MID area.

Disaster Specific Overview

On June 25-26, 2021, Detroit experienced a 1 in 1,000-year rainstorm (0.01% probability), resulting in 6-8 inches of rain in a 12-hour period in some areas of the city. This amount of rain far exceeded the capacity of the city's infrastructure, which was designed to withstand 1.5-3 inches of rain in a 24hr period and was the root cause of flooding. Between 32,000 - 47,000 households (majority (82%) low-to-moderate income) were directly impacted by the disaster, majority of those located in City Council Districts 4, 6, 7.



Gauge Adjusted Radar Rainfall Total

Parts of Detroit received 8 inches or more of rain in a span of 12 hours which is the equivalent of a .01% probability storm.

The storm led to flooding on streets and freeways, as well as flooding in residential and commercial basements. In addition, there were power supply disruptions at the Freud and Connor pump stations, as well as collapsed sewer lateral service lines coming from single-family residences and capacity issues with the city's combined storm water and sewer system.

The following conditions were not the primary cause of the flooding, but they exacerbated the impact according to post event engineering analyses-

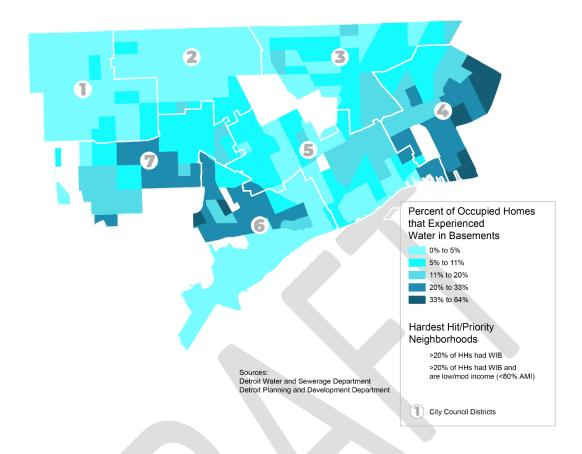
- The City's combined storm water and sewer system was only designed to handle a 10-year storm and the city was impacted by a 1 in 1,000-year storm.
- Four (4) of Twelve (12) pumps at Connor Creek and Freud pump stations lost power and stopped working, and a cable was severed on June 23 by a contractor.
- Freud Pump station had weak power supply and dipped in sustained voltage and was unreliable throughout the storm.

- The city has limited green storm water infrastructure, and the infrastructure in place was also not designed for this level of rainfall.
- The Detroit River overflowed due to the storm and as a result of high fluctuating lake levels.



Basement Back-Ups

One of the primary impacts of the storm was basement back-ups. Seventy percent (70%) of claims made to FEMA were related to water in basements as a result of the storm.



Percent of Occupied Homes that Experienced Water in Basements

Districts 4,6, and 7 experienced the highest concentration of water infiltration of water in basements. The average height of water reported in FEMA claims was 10 inches.

Summary

To fulfil the requirements of this allocation, the City of Detroit must submit to HUD an Action Plan for Disaster Recovery that identifies its unmet recovery and resilience needs. This Action Plan outlines the proposed use of CDBG-DR funds and eligible activities available to assist impacted neighborhoods to meet unmet housing, infrastructure, planning, and other needs that have resulted from the impacts of subsequent flooding events due to heavy rains. Specifically, this plan aims to promote and ensure fair access to housing for low-to moderate income residents, and strengthen neighborhoods impacted by the disaster by investing in housing, infrastructure, and public facilities. In addition, the Action Plan describes how CDBG-DR funds will be targeted toward and meet the needs of vulnerable communities, including those with low to moderate income, limited English proficiency, racially and ethnically concentrated communities, and individuals experiencing homelessness.

The City of Detroit has been engaging local communities and gathering data for the unmet needs assessment since the 2021 disasters. To ensure consistency of the CDBG-DR Action Plan with applicable regional redevelopment plans and other recovery initiatives, Detroit initiated meetings with various several state, local municipal officials, and non-profit organizations. These meetings have been beneficial in gathering information about the impacts of the storm, existing challenges to address, and solutions. Detroit continues to work with local governments and non-profit organizations to collect information.

Unmet Need and Proposed Allocation

Based on the calculation of unmet needs provided by HUD utilizing FEMA data, 75% of the total unmet need for Detroit for the disaster equated to unmet Housing needs. That assessment correlated to the amount of FEMA Individual Assistance Claims and SBA Claims received as a result of the disaster, as well as logged complaints from DWSD. The City of Detroit has identified housing and infrastructure, including public facilities, as key activities for addressing unmet need.

While the second appropriation has fulfilled the projected unmet need as calculated by FEMA, the city has identified additional needs based on pre-disaster data. The level of unmet needs is significantly greater than the amount of funding available. Therefore, the City proposes activities that align with accessible funding and activities closest to the impacts of the disaster. The City will hold two meetings with residents and stakeholders. This will assist the city with aligning the proposed funding with residents' needs. The City of Detroit has proposed using the CDBG-DR funding to address the following unmet needs: housing, infrastructure, and public facilities.

HUD estimated the total financial cost of unmet need to be \$124 million, with an additional 15% or \$18.5 million for mitigation activities. The unmet need calculation in disaster impact areas in Michigan is comprised of \$92.3 million housing, \$29.1 million business, and \$2.1 million in public assistance. The City of Detroit estimates that approximately 30,000 households experienced water in basements or other storm-related impacts.

The City, through its Housing and Revitalization Department (HRD), anticipates delivering the proposed activities in coordination with Detroit Water and Sewer Department (DWSD), Subrecipients and Developers. The primary objectives of this plan is to directly serve income eligible homeowners and renters in the hardest hit neighborhoods by assisting with eligible home repairs that were impacted by the flooding, either directly or indirectly. Additionally, the objective is to serve low-mod income renters by preserving, rehabbing and/or constructing affordable housing units in the City of Detroit.

Furthermore, the city proposed investing in infrastructure and public facilities activities both for recovery and mitigation, to provide flood protection and prevent such impacts from happening

again in the future. Public facilities improvements will safeguard emergency shelters against future storm events and protect vulnerable populations.

Table 1: Unmet Need and Proposed Allocation

Category	Remaining Unmet Need*	% of Unmet Need	Original Allocation Amount	Second Allocation Amount	% of Program Allocation Amount	Second % of Program Allocation Amount
Administration	\$0	0%	\$2,879,550	\$1,881,850	5.0%	5.0%
Planning	\$0	0%	\$1,500,000	\$1,000,000	2.60%	3%
Housing	\$61,867,587	64.44%	\$45,699,450	14,343,140	79.3%	39%
Infrastructure	\$5,688,311	5.92%	\$0	\$15,000,000	0%	40%
Economic Revitalization	\$19,516,097	20.33%	\$0	\$0	0%	0%
Public Services	\$1,422,518	1.48%	\$0	\$0	0%	0%
Mitigation	\$7,512,000	7.82%	\$7,512,000	\$4,909,000	13%	13%
Total	\$96,006,513	100%	\$57,637,000	\$37,637,000	100%	100%

^{*}HRD used the total amount of unmet need as provided by FEMA for the State of Michigan that was allocated (\$74,744,000) and divided the total amount allocated to Detroit (\$50,079,000). That equated to 67% of the unmet need allocation being attributed to Detroit. HRD Used 67% multiplied by the total unmet need in each category as provided by FEMA for the State of Michigan, resulting in the remaining unmet need calculations in the table.

Table 2: 2021 Disasters

State	Disaster	Total HUD	Plus	Unmet Need	Allocation at	Unmet	Mitigation
	Covered	Formula	Mitigation	+ Mitigation	100% of total	Needs at	at 100% of
		Unmet	@15% of	(Rounded to		100% of	total
		Needs	unmet	000)		Total Unmet	Mitigation
			needs			Needs	
MI	4607	123,591,000	18,539,000	\$142,130,000	\$142,130,000	123,591,000	18,539,000

Table 3: Local Allocations for 2021 Disaster

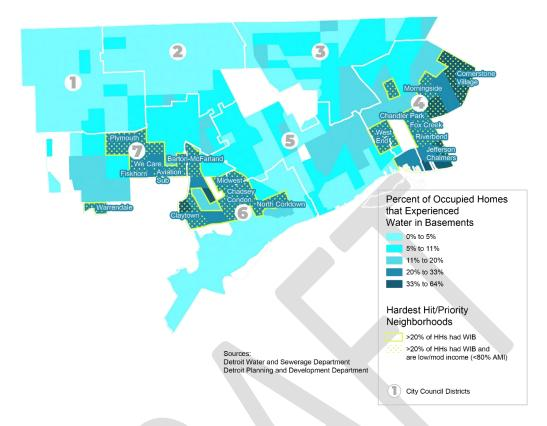
Disaster	Grantee(s)	Total	Unmet	Mitigation
	Detroit	\$95,228,000	\$82,807,000	\$12,421,000
MI-4607	Dearborn	\$27,005,000	\$23,483,000	\$3,522,000
	State of Michigan	\$19,897,000	\$17,301,000	\$2,596,000
	Total	\$142,130,000	\$123,591,000	\$18,539,000

III. Unmet Needs Assessment

Overview

HUD has identified the entire City of Detroit as a MID "Most Impacted and Distressed" area. In accordance with HUD guidance, the City of Detroit analyzed the impacts of the disaster to identify the level of citywide damage, which will be used as the basis for an unmet needs assessment and identification of priorities for CDBG-DR funding. During the storms on June 25-26, 2021, more than 8 inches of rain fell in a 12-hour period in some areas of the city, causing flooding of homes, businesses, streets, and highways. While the entire City of Detroit was impacted by the storms, there were areas in the city that experienced more impact due to being in lower lying areas. This includes the following neighborhoods:

- District 4: Cornerstone Village, Morningside, Chandler Park, Fox Creek, Riverbend, Jefferson Chalmers, West End
- District 6: Midwest, Chadsey-Condon, Claytown, North Corktown, Michigan-Martin
- District 7: Aviation Sub, Garden View, Plymouth-I96, Plymouth-Hubell, Paveway, We Care Community, Fiskhorn, Joy-Schaefer, Warrendale, Warren Ave Community, Barton-McFarland



Percent of Occupied Homes that Experienced Water in Basements X Low-to Moderate Income Neighborhoods

With a few exceptions, hardest hit neighborhoods are also low-to-moderate income neighborhoods.

The City of Detroit, through its unmet needs assessment, identified various unmet disaster recovery needs, especially related to Housing and Infrastructure. Many residential neighborhoods and public facilities experienced basement backups due to a variety of factors, including but not limited to, rain events beyond the capacity of the existing public sewer system, power failures that impact pumping stations, and private infrastructure such as collapsed or cracked sewer lateral service lines attached to houses. These issues can exacerbate a significant rain event that causes basement backups. In addition, the city experienced flooding of highways, and streets due to aging infrastructure and climate change. Public facilities such as emergency shelters experienced flooding which forced some shelters to close and move to temporary locations.

During the June 25-26, 2021, rain event, up to 8 inches of rain took several days to recede from basements and streets, and it took more than two months to remove debris and clean and sanitize basements of our most vulnerable population, and some residents, due to lack of resources, had to wait even longer. Detroit Department of Public Works (DPW) and General Services Department (GSD) removed and picked up debris in all impacted neighborhoods. The DWSD not only cleaned public sewers and street catch basins, DWSD also contracted to have

several hundred basements cleaned and sanitized for seniors, persons with disabilities and those with young children in the home.

In Michigan, specifically in Detroit, most families use their basements as family rooms or recreation areas and for storage, including for some of their most cherished belongings. Not only did the homes have basement backups in June 2021, two lower eastside neighborhoods had backups in June 2016 after a heavy rainstorm, and several neighborhoods across the city experienced basement backups and flooding in August 2014, with a rainfall of 4.57 inches. Those few homeowners that were able to take measures to protect their basements after the 2014 and 2016 rain events, - such as installing backwater valves, did not experience basement backups and in-home flooding during the June 25-26, 2021, storm. However, due to the city's poverty level and 49% rental rate of single-family homes, most residents that continue to have basement backups are unable to install a backwater valve and maintain their sewer lines, which is why the City launched the Basement Backup Protection Program in May 2022 and seeking the HUD CDBG-DR funding to add sewer lateral service line replacements as part of the scope of work.

The City of Detroit experienced a 1 in 1,000-year rainstorm (0.01% probability), resulting in 6-8 inches of rain in a 12-hour period in some areas of the city. Districts 4, 6, and 7 were identified as hardest hit areas. FEMA existing flood designation for the City of Detroit does not place all the hardest hit districts within a Special Flood Hazard Area (SFHA) outside of district four. SFHA are defined as flood event having a 1% chance of being equaled or exceeded in any given year. Unlike what is predicted by the FEMA flood maps, there is third party data from First Street Foundation that indicates much of the City is prone to a 1% flooding event. First Street Foundation released flood risk data, which is a more predictive model of flooding in the city, includes areas of districts 4, 6, and 7 having 1% annual chance of experiencing flooding. The data identifies 70% more properties nationwide with flood risk than the FEMA SFHA maps. ¹

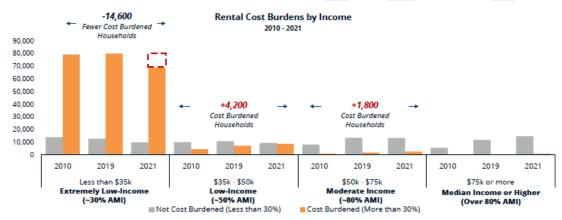
¹ Matheny, K. (2020, June 29). What's your home's flood risk? new study measures it for every parcel nationwide. Study maps flood risk for Michigan homes, every US parcel retrieved March 11,2024, from https://www.freep.com/in-depth/news/local/michigan/2020/06/29/flood-risk-michigan-homes-map-first-street-foundation/3258043001/

The analysis uses the best available information from federal, state, and local resources to fully identify the total impacts, resources, and remaining unmet recovery needs and inform the programming of the City of Detroit Community Development Block Grant – Disaster Recovery (CDBG-DR) resources.

a. Housing Unmet Need

Disaster Damage and Impacts Pre-Disaster Housing Conditions

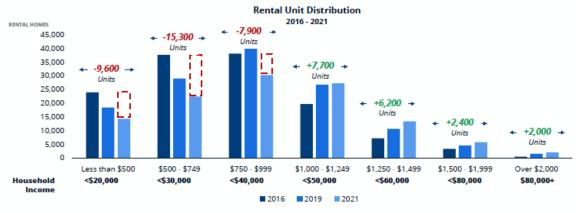
While the disaster led to many unforeseen circumstances for Detroit residents, the housing unmet needs predate the date of the disaster. 25% (roughly 68,000) of Detroit households were cost burdened (meaning they paid more than 30% of their income on housing) prior to the disaster. Consequently, disaster recovery expenses fell on homeowners and renters already experiencing economic hardships.



Sources: ACS 1-Year Estimates 2010 - 2021: HR&A Advisors

The number of low- and moderate-income cost burdened renter households has nearly doubled since 2010. While extremely low-income renter households' have declined, it may be indicative of their inability to find affordable housing within the city. Rent growth rate in the city is larger than the Metropolitan Statistical Area (MSA). Between 2019-2021 the City of Detroit annual rent growth was 4.5% while the MSA was only 4.0%.

Renters earning less than \$35,000 face a substantial rental supply gap. However, there is an opportunity to rehabilitate vacant housing units to bridge the supply gap. Between 2016 and 2021 the City of Detroit has lost over 32,000 rental units affordable to low-income families earning less than \$40,000 annually.



Sources: ACS 1-Year Estimates 2016 - 2021; HR&A Advisors

The City is losing the low rent and naturally occurring affordable housing units. These units have deferred maintenance in general, and flooding events likely cause low rent units to go vacant.

The proposed activities will improve access to safe and healthy housing for low-to-moderate (LMI) people who otherwise do not have access to the resources to prevent the impacts of disasters such as these. LMI Detroit residents can face unique challenges and have more difficulty responding to disaster events than the general population due to physical and financial capabilities, health concerns, and location and quality of their housing, among other factors.

While CDBG-DR requires that at least 70% of all program funds will benefit LMI persons or households, the City is proposing that 100% of CDBG-DR activities will benefit LMI persons or households. The table below shows the HUD income limits by Area Median Income (AMI) and by number of persons within a household. ²

Table 4: HUD Income Limits – Detroit-Warren-Livonia, MI, 2023

2023 Income	1	2	3	4	5	6	7	8 Person
Level	Person							
Extremely Low	\$19,900	\$22,750	\$25,600	\$30,000	\$35,140	\$40,280	\$45,420	\$50,560
Income (30% AMI)								
Very Low Income	\$33,150	\$37,900	\$42,650	\$47,350	\$51,150	\$54,950	\$58,750	\$62,550
(50% AMI)								
Low and	\$53,050	\$60,600	\$68,200	\$75,750	\$81,850	\$87,900	\$93,950	\$100,000
Moderate Income								
(80% AMI)								

-

² United States. Department of Housing and Urban Development (HUD). (February 27, 2023). Fair Market Rents and Income Limits. Retrieved from https://www.huduser.gov/portal/datasets/il.html

Single Family v. Multi-family Needs; Owner Occupied v. Tenant

The housing stock in the City of Detroit is comprised overwhelmingly of detached, single-family houses. A 2015 study found that roughly 65% of Detroit's housing stock was single-family houses, nearly all of which were detached dwellings. Detached duplexes are also a standard of Detroit's housing typology, but the study found that duplexes accounted only for another 7% of the overall stock. ³ Single-family homes are most distressed stock and most susceptible to becoming obsolete after a flooding event.

These typological characteristics were born out in FEMA claims data. Nearly all claims---94% to be specific---concerned damages to single-family and duplex properties. This statistic makes intuitive sense. Detroit's far-flung neighborhoods are mostly suburban in character, and these are precisely the neighborhoods that were among the hardest hit.

However, unlike typical detached single-family neighborhoods across the United States, in Detroit, many residents of such neighborhoods rent. This is in large part an outcome of the foreclosure crisis and Great Recession. In 2021, an estimated 49% of occupied Detroit housing units were renter-occupied.⁴ This figure is consistent with FEMA claims data---47% of FEMA claimants were renters.

Table 5: Pre-Disaster Renter and Owner-Occupied Housing for 2021

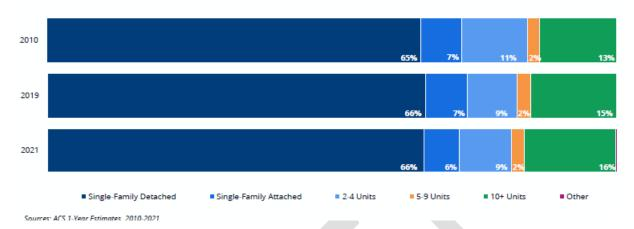
	Renter - Occupied (#)	Renter - Occupied (%)	Owner - Occupied (#)	Owner - Occupied (%)	Vacancy Rate (%)
City of Detroit	122,645	38%	129,084	40%	22%

Over 20% of Detroit's existing housing stock remains vacant. Single-family detached and attached units make up 54% of rental occupied residential units. Single-family housing continues to be the backbone of Detroit's housing supply, housing over two-thirds of residents. Detroit's small multi-family housing stock has declined over the past decade. These are mostly naturally affordable and often house family households.

³ https://www.washingtonpost.com/news/wonk/wp/2015/09/21/the-most-popular-type-of-home-in-every-major-american-city-charted/

⁴ US Census Bureau. 2021 American Community Survey

Detroit Occupied Housing Units by Typology 2010 - 2021



A total of 66,090 households applied for FEMA IA assistance, including 34,843 owner-occupied households and 31,247 renter households. The median income among all claimants was \$23,400 and 70% of all claimants were uninsured.

Table 6: FEMA Individual Assistance -2021

	# of	# of	# Inspected	# Received	Total FEMA	Average FEMA
	Applicants	Inspections	with	Assistance	Verified Loss	Verified
			Damage			Amount
Owner	34,843	26,754	22,753	22,596	\$70,007,590	\$3,516.27
Occupied						
Renter	31,247	23,167	18,689	12,640	\$21,101,107	\$818.32
Occupied						

Public Housing and Affordable Housing

Definition of Affordable Rents

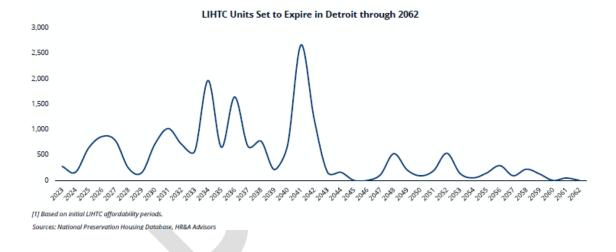
The federal government defines affordable rents as housing costs that do not exceed 30% of a household's monthly income. For renters, these costs include rent and basic utilities (electric, gas and water). There are two basic types of affordable rental housing in Detroit:

 Naturally occurring: This type of housing is not government regulated but is considered affordable to households at market rate because costs amount to less than 30% of their monthly income. Regulated: This type of housing is subsidized by government programs to ensure that low-income households do not pay more than 30% of their income on rent, or that rents are restricted at a level that is affordable for low-income households.

There are two broad categories of regulated affordable housing:

- Public Housing: Owned and operated by Detroit Housing Commission.
- Other regulated housing: Privately owned but offer affordable rents for lowincome tenants.

The City of Detroit was in the midst of an affordable housing crisis prior to Disaster. Cost burden and lack of affordable housing were identified as one of the housing issues faced by the City. At the time, more than 68,000 households had rent and other expenses exceeding 30% of the household income. The City of Detroit has identified a significant need for affordable units for family households with children and no spouse and for single person households. About 60% of Multifamily naturally occurring affordable housing (NOAH) units are 1-bedroom units. There are limited number of larger NOAH units, challenging the ability of lower-income families in finding housing. In the next five years, nearly 3,000 affordable housing units funded through LIHTCH will lose their affordable requirements without further intervention.



Fair Housing, Civil Rights Data and Advancing Equity

It is the goal of City that when funding decisions are made regarding CDBG-DR, that these decisions advance equity and reduce barriers that residents may face when accessing federal funding. The City considered this in both its outreach to residents for public feedback on the CDBG-DR Action Plan, and in the initial program design for the proposed activities.

HRD has performed an assessment, using the U.S. Census, of Detroit's vulnerable populations, including members of protected classes under fair housing and civil rights laws, racially and ethnically concentrated areas, and concentrated areas of poverty.

Homeless Shelters

Disaster recovery must take into account the needs of people experiencing homelessness as many formal supports (shelters and supportive services) and informal supports (e.g., community resource sharing) may be impacted. To review the unmet need for homelessness in Detroit, the 2021 Point in Time count was reviewed. The Point In Time (PIT) count measured the number of sheltered and unsheltered people experiencing homelessness on a single night in Detroit (HUD 2021 Continuum of Care Homeless Assistance Programs Homeless Populations and Subpopulations)⁵.

As shown in the table below, the City of Detroit could estimate on any given night in 2021, 1,293 or more people are experiencing sheltered homelessness (1047 households in Emergency Shelter and 246 households in Transitional Housing), 86 or more people are experiencing unsheltered homelessness (living on the street, or staying in a place not meant for human habitation), and 1,376 or more individuals in total are experiencing sheltered and unsheltered homelessness on a single night (HUD 2021 Continuum of Care Homeless Assistance Programs Homeless Populations and Subpopulations).

Table 7: City of Detroit Point in Times Count Results 1/27/2021

City of Detroit Point in Times Count Results 1/27/2021							
	Shel	tered					
CoC	Emergency	Unsheltered	Total				
	Shelter Housing			Households			
2022	1279	210	202	1,691			
2021	1047	246	86*	1,376			

^{*}Unsheltered PIT Counts were not conducted in 2021 due to COVID-19. 2021 & 2022 Point In Time Count, HUD Exchange, PIT and HIC Data Since 2007

Table 8: City of Detroit Total Year-Round Housing Inventory Count by CoC

City of Detroit Total Year-Round Housing Inventory Count by CoC						
CoC-501	Total Beds					
	Shelter Beds	Housing Beds				
2022	991	279	1,270			
2021	997	337	1,334			

Source: 2021 & 2022 Point In Time Count, HUD Exchange, PIT and HIC Data Since 2007⁶

⁵ 2021 Point-in-Time Count MI-591 Detroit https://files.hudexchange.info/reports/published/CoC_PopSub_CoC_MI-501-2022 MI 2022.pdf

⁶ https://www.hudexchange.info/resource/3031/pit-and-hic-data-since-2007/

It is important to note, the City of Detroit does not operate any homeless shelters. However, several are Subrecipient non-profit organizations that receive CDBG public service and Emergency Solution Grant (ESG) funds that provide emergency homeless prevention by way of transitional housing for the most vulnerable population. This plan proposes supporting Emergency Shelters improvements as a public facility activity.

Public Services

CDBG-DR funds may be used to provide public services to complement activities intended to address housing, infrastructure, and economic revitalization. Examples of these public services are housing counseling, legal advice and representation, job training, mental health, and general health services. They would need to be made accessible to individuals with disabilities including, but not limited to, mobility, sensory, developmental, emotional, cognitive, and other impairments. The City of Detroit allocates half of the 15% Public Service Cap (average of \$2,500,000) of its annual CDBG funding to assist low-and-moderate income households by way of public services programs. These programs prioritize education, public safety, and health and senior services. Households facing issues outside of the scope of our housing projects will be referred to Detroit Housing Services and Detroit Housing Network, both of which provide wrap around housing services. Detroit Housing Services provides direct case management assistance to Detroiters, helping displaced residents navigate often complex re-housing processes. Detroit Housing Network offers a housing resource helpline to connect low-income individuals, families, seniors, the disabled and those experiencing homelessness to legal and housing counseling services. Based on this assessment, the City of Detroit is not proposing to complete any public service activities and/or projects with its CDBG-DR funds.

Income Demographics

The U.S. Census Bureau reports that as of the 2020 Census, the City of Detroit is estimated to have a population of 639,111 people. Of the total population, the U.S. Census estimated the following (population estimates as of July 1, 2021):

- 546,653 or 85.5% of the population is low-to moderate income and the median household income is \$32,498.
- 33.2% of the population lives in poverty.
- 496,534 or 77.7% of the population is Black or African American
- 52.7% of the population is female.
- 13.9% of the population is 65 years of age or older.
- 15.3% of the population under the age of 65 has a disability.
- 5% of the population has limited English proficiency.

The proposed uses of CDBG-DR are for low-to moderate income households only. All marketing materials specific to CDBG-DR programs will include detailed information on who is eligible, how eligible residents can apply and how applicants will be prioritized due to the amount of need versus funding available. HRD will coordinate with the Department of Neighborhoods, and non-profit organizations serving targeted neighborhoods, to ensure there is sufficient notice of program launch.

HRD used U.S. Census data to inform the types of accommodations needed for outreach related to the Action Plan, and will implement the similar measures below for program outreach and launch to reduce barriers applicants may face when enrolling in the program:

- Information was released on several different platforms, including the CDBG-DR
 Webpage, HRD's Social Media platforms, Department of Neighborhoods newsletters
 and "DON casts", and featured on the City's Channel 10 used for resident programming,
 and email blasts to non-profit partners serving low-to moderate income residents.
- Meetings were accessible by phone and online via the Zoom platform and although held in the evening, meetings were recorded and shared on the Disaster Recovery webpage for residents to access on demand.
- Closed caption was used during the meetings to assist attendees, and the City's Department of Civil Rights, Inclusion and Opportunity Department (CRIO) offered interpreter services including interpretation services and reasonable ADA accommodations.
- All flyers for the meetings as well as the meeting presentation slides were translated into Spanish, Bengali and Arabic, and posted to the Disaster Recovery Webpage.

Table 9: LMI Analysis – Overall & Federally Declared Disaster Areas

Municipality	Non-MID	Non-MID	Non – MID	MID – Total	MID Total	MID –
	Total	total	Percentage	LMI Person	Population	Percentage
	LMI	Population	LMI			LMI
	Persons					
Detroit	*	*	*	546,653	639,111	85.5%

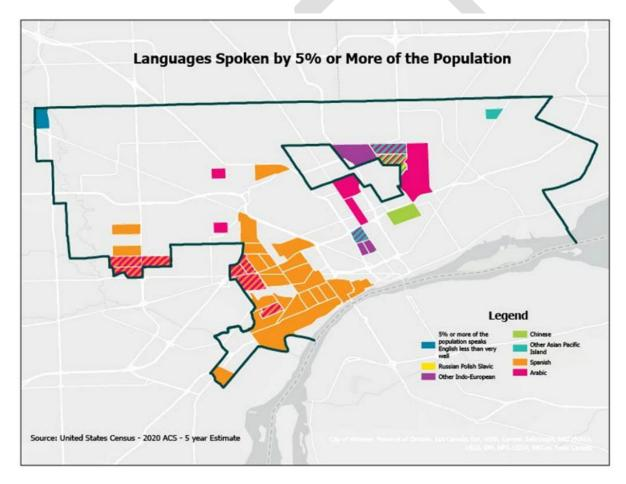
^{*}The entire City of Detroit has been declared a MID, therefore there is no Non-MID population.

Table 10: Limited English Proficiency Breakdown of Disaster – Related Areas

	Number of Speakers in MID Area	Percent of Population in MID Area
Limited English Proficiency	89,882	5.5%

Arabic	88,792	5.4%
Spanish	66,811	4.1%
Other Indo-European	41,331	2.5%
Language		
Other Asian Pacific	9,061	0.6%
Island Language		
Russian, Polish, Slavic	8,583	0.5%
Chinese	4,992	0.3%

In Detroit, 89,882 people speak English with limited proficiency. The main languages spoken at home are Arabic, Spanish, and Bengali. There are 88,792 Arabic speakers, 66,811 Spanish speakers, and 41,331 speakers of other Indo-European languages. The map below shows census tracts where 5% or more of the population has limited English proficiency and where 5% or more of the population speak another language at home.



Languages Other Than English Spoken by 5% or More of the Population

Three of Detroit's primary languages are not English. Arabic is spoken in neighborhoods bordering Dearborn, Bengali is spoken in neighborhoods bordering Hamtramck, and Spanish is spoken in Southwest Detroit.

b. Infrastructure Unmet Need

Disaster Damage and Impact – Infrastructure

The City of Detroit experienced a 1000-year storm in June of 2021. The City's infrastructure is built for a ten-year flood, and the disaster pushed existing systems over their capacity. Leading up to the storm, Detroit Water and Sewerage Department (DWSD) routinely maintained sewer-catch basin cleanout throughout the city. This is important because there is a combined sewer system where all sewage from residential, commercial, and industrial sources flow to the same place. Fluctuating lake levels add pressure to the sewer system. If there is a rise in lake or river levels, that water also flows to the sewer system.

Detroit's impervious surfaces cause stress on the sewer system by funneling stormwater into sewers instead of absorbing it into the ground. In addition, much of the surrounding counties drain through the City of Detroit, making Detroit the bottom of the water shed. Based on a sample of DWSD customers, approximately 30,000 houses have broken lateral sewer lines. Key water treatment pumping stations have inconsistent, weak power supply. Consequently, heavy rain events, like the storm in June, can cause all combined sewage and rainwater to overflow into basements, residential streets, and local highways.



⁷ **November 23, 2021.**Detroit homes are being overwhelmed by flooding — and it's not just water coming in. *NPR*. https://www.npr.org/2021/11/23/1037540261/detroit-homes-are-being-overwhelmed-by-flooding-and-its-not-just-water-coming-in

Freeway Flooding. Much of Detroit's freeway network experienced severe flooding, submerging vehicles and grinding travel to a halt.

Public Facilities

Public facilities such as emergency shelters experienced damage. In 2021, the City of Detroit funded 963 emergency shelter beds, consisting of 14 year-round shelters and 3 warming centers. The 2021 disaster impacted several emergency shelters. 110 non-city funded shelter beds had to come offline, and residents were moved to a temporary location funded by the City of Detroit. An additional 55 city funded beds had to move to temporary locations. Several shelters sustain damage to their buildings that did not result in a loss of beds but changes in operations such as having to relocate where meals were served, residents being unable to do laundry until the flooding was fixed, and areas of the building that couldn't be accessed.

Recognizing the City's long and well-documented infrastructure challenges, as well as its ongoing efforts to mitigate future flooding in our most vulnerable areas, the City of Detroit is committed to rebuilding resiliently. In assessing unmet needs, it is important to consider the additional costs of safeguarding housing and community development investments from future disasters. As such, the City of Detroit will also seek to invest resources into public facilities that mitigate damage from future disasters.

Protective Infrastructure as one of the City's recovery and mitigation projects will be developed in a manner that considers an integrated approach to housing, infrastructure, economic revitalization, and overall community recovery. The City of Detroit will continue to work with Federal, State and neighboring local jurisdictions to provide guidance on promoting a sound short-and-long term recovery plan in the affected areas by coordinating available resources to help in the restoration and recovery of damaged communities. Disaster recovery presents affected communities with unique opportunities to examine a wide range of issues such as housing quality and availability, environmental issues, and the adequacy of existing infrastructure.

c. Economic Revitalization Unmet Needs

Disaster Damager and Impact – Economic Revitalization

The disaster's impact on businesses was less severe than its impact on housing. FEMA and SBA claims data show that residential areas comprised a majority of the impact area. In total, 66,356 claims were submitted to FEMA for residential damages versus the 16,786 applications that were submitted to SBA for business damages. Moreover, 90% of the SBA applications for businesses concerned home-based businesses.

Businesses were also more likely to carry insurance for the damage they incurred. Only 28% of SBA applicants lacked insurance versus the 70% of FEMA claimants who lacked it.

In the end, just 202 (1.2%) out of the total 16,786 SBA applications were approved for non-residential businesses. SBA assessed the unmet need of these applications at \$3.2 million, which is an average of roughly \$16,000 per applicant.

While these statistics may be stark, they are not surprising. The hardest hit areas of the MID were residential neighborhoods, not job centers or entertainment destinations. Most economic activity in Detroit neighborhoods is retail-oriented, a sector that has suffered for decades dating back to the mid-1900s when retail flight followed white flight to the suburbs. Since then, institutional barriers in the financial industry and elsewhere have suppressed the retail economy in Detroit. As a result, retail businesses in Detroit neighborhoods are few and Detroiters often shop in the suburbs or online to meet their needs. Hence, the impact of the disaster on businesses was limited.

d. Mitigation Only Activities

As required by HUD, the City of Detroit developed a mitigation needs assessment based in part on the FEMA approved ⁸City of Detroit Hazard Mitigation Plan. This assessment addresses current and future risks, including hazards, vulnerability, and impacts of disasters and identifies appropriate mitigation actions to reduce the highest risks that Detroit faces.

Overview of City of Detroit Hazard Mitigation Plan

The goal of the Hazard Mitigation Plan (HMP) is to minimize or eliminate long-term risks to human life and property from known hazards by identifying and implementing cost-effective hazard mitigation actions. The City of Detroit's HMP extensively reviews alternatives and designed strategies that would work best for the City. The plan provides carefully considered directions to City government by studying the overall damage potential and ensuring that funds are well spent.

Hazard mitigation does not mean that all hazards are stopped or prevented. It does not suggest complete elimination of the damage or disruption caused by such incidents. Natural forces are powerful, and most natural hazards are well beyond our ability to control. According to the Federal Emergency Management Agency (FEMA), hazard mitigation includes any sustained action taken to reduce or eliminate long-term risk to life and property from future disasters. Every community, including Detroit, faces different hazards and has different interests and

⁸ Detroit Office of Homeland Security & Emergency Management. *City of Detroit Hazard Mitigation Plan,* January 2022. by Detroit Office of Homeland Security & Emergency Management.2022. https://detroitmi.gov/sites/detroitmi.localhost/files/2022-02/Detroit%20HMP2021%20FullPlan FINALDraftPublicPost 2.3 0.pdf

resources to bring to bear to address its problems. As there are many ways to deal with natural hazards and many agencies that can help, there is no one solution to managing or mitigating their effects.

Risk Landscape – Current and Future Hazard

Located in southeastern Michigan, Detroit is the largest city in Michigan, and the 26th largest city in the United States in 2020. ⁹Founded in 1701, the city was named the Ville d'Etroit or "City of the Straight" because of its position on the Detroit River. The Detroit River separates the City of Detroit from the City of Windsor, Ontario and serves as an international boundary between the United States and Canada.

Detroit is on the northern banks of the Detroit River and south of Lake St. Clair. The land area of Detroit comprises 138.7 square miles and has an altitude of 581 feet, as measured at the Detroit River.

Due to the increase in developments across the City of Detroit, the floodplains are impacted which contributes to flooding being a major hazard in Detroit. Prior to the developments, rainfall would simply soak into the ground, or slowly find its way to the river. With impervious surfaces the rainfall runs off quickly to the streets and man-made channels and pipes. Floods cause significant damage to public and private property, disable utilities, make roads and bridges impassable, destroy crops and agricultural lands, cause disruption to emergency services, and result in fatalities.

The Detroit MHP developed a risk assessment to rate the likelihood of any disaster harming Detroit. Below charts 1, 2, and 3 illustrate Flooding as the greatest hazard risk for the City of Detroit.

Chart 1. Hazard Risk

⁹ Detroit Office of Homeland Security & Emergency Management. City of Detroit Hazard Mitigation Plan, January 2022.pg 5. https://detroitmi.gov/sites/detroitmi.localhost/files/2022-02/Detroit%20HMP2021%20FullPlan FINALDraftPublicPost 2.3 0.pdf

Hazard	Potential for Causing Death	Population Affected	Property and Economic Damage	Local Response Capability
Flooding	2	4	4	5
Infrastructure Failure – Energy Emergency	1	4	3	3
Structural Fires	4	2	3	4
Extreme Winter Weather	3	5	1	2
Extreme Summer Weather	2	2	2	2
Hazardous Materials Releases	4	2	2	3
Public Health Emergencies	3	2	1	2
Civil Disturbance	2	2	3	2
Public Transportation Accidents	3	2	1	3
Petroleum and Natural Gas Pipeline Accidents	2	3	2	2
Drought	2	2	0	2
Nuclear Power Plant Accidents	1	2	3	2
Oil/Natural Gas Well Accidents	0	1	3	2
Earthquake	1	1	1	2 1

Chart 2

Hazard	Likelihood of Occurrence (25%)	Potential for Causing Death (25%)	Population Impacted (20%)	Physical and Economic Damage (20%)	Local Response Capability (10%)	Total	2015 Rank	2021 Rank
Civil Disturbance	2 (.50)	2 (.50)	2 (.50)	3 (.60)	2 (.20)	2.30	5	8
Drought	2 (.50)	2 (.50)	2 (.40)	0 (.0)	2 (.20)	1.70	11	11
Earthquake	1 (.25)	1 (0.25)	1 (.20)	1 (0.20)	(.20)	1.1	10	14
Infrastructure Failure	5 (1.25)	1 (0.25)	4 (.80)	3 (.60)	(.30)	3.20	3	2
Extreme Summer Weather	4 (1)	(.50)	2 (.50)	2 (.40)	(.20)	2.60	6	5
Extreme Winter Weather	4 (1)	3 (.75)	5 (1)	1 (.20)	(.20)	3.15	1	4
Structural Fires	3 (.75)	4 (1)	2 (.40)	3 (.60)	4 (.40)	3.15	2	3
Flooding	3 (.75)	2 (.50)	4 (.80)	4 (.80)	5 (.50)	3.35	6	1
Hazmat Releases	2 (.50)	4 (1)	2 (.40)	2 (.40)	3 (.30)	2.60	7	6
Nuclear Power Plant Accident	1 (.25)	1 (.25)	2 (.40)	3 (0.60)	2 (.20)	1.70	9	12
Oil/Natural Gas Well Accident	1 (.25)	0 (.0)	1 (.20)	3 (.60)	2 (.20)	1.25	9	13
Pipeline Accident	1	2	3	2	2	1.75	12	10

Hazard	Likelihood of Occurrence (25%)	Potential for Causing Death (25%)	Population Impacted (20%)	Physical and Economic Damage (20%)	Local Response Capability (10%)	Total	2015 Rank	2021 Rank
	(.25)	(.50)	(.60)	40)	(.20)			
Public Health	4	3	2	1	2	2.55	4	7
Emergency	(1)	(.75)	(.40)	(.20)	(20)	2.55	4	_ ′
Public	2	3	2	1	3			
Transportation Accident	(.50)	(.75)	(.40)	(.20)	(.30)	2.15	8	9

Chart 3. Significant Natural Hazard

Detroit Office of Homeland Security & Emergency Management. City of Detroit Hazard Mitigation Plan, January 2022, https://detroitmi.gov/sites/detroitmi.localhost/files/2022-02/Detroit%20HMP2021%20FullPlan FINALDraftPublicPost 2.3 0.pdf

Significant Natural Hazards								
Natural Hazard		Time of Poter	Last Major Event					
	Spring	Summer	Fall	Winter	Year	Location		
Energy Emergency	X	X	X	X	2021	City-Wide		
Extreme Summer Weather	Х	Х			2020	City-Wide		
Extreme Winter Weather			Х	Х	2021	City-Wide		
Structural Fires	X	X	X	X	2021	City-Wide		
Hazardous Materials Release	Х	Х	Х	Х	2019	SW Detroit		
Public Health Emergency	Х	Х	Х	Х	2020	Nationwide		
Floods	Χ	X	X	X	2021	City-Wide		

As the risk assessment tables demonstrate, flooding is at the forefront of Detroit's hazard risks. Consequently, mitigation activities will be geared towards reducing the potential losses and preventing Detroit's vulnerability to flood disaster events.

Hazard & Vulnerability Risk Analysis

¹¹Flood Insurance History

The City of Detroit has been a part of the National Flood Insurance Program (NFIP) since 1974 with an initial Flood Insurance Rate Map (FIRM) identified in 1981. In 2017, the City joined the Community Rating System (CRS) and maintains a Class 8 rating.

According to NFIP, there are 403 policies in force in Detroit. These policies provide insurance worth \$82,121,200 as of 2021. The NFIP Repetitive Loss/Severe Repetitive Loss data provided indicates a total of 64 RL/SRL properties with a net total claim of \$1,437,151.30. The National Center for Environmental Information (NCEI) estimates total property losses for a 15-year period to be \$169,600,000 for an average loss of \$11.3 million per year. These figures would suggest that adequate coverage is provided to those who would be most impacted by river flooding in Detroit. According to NOAA, the River Rouge crested above flood stage in Detroit on 41 occasions between 1968 and 2021. When combined with other flooding events recorded

¹¹ Detroit Office of Homeland Security & Emergency Management. *City of Detroit Hazard Mitigation Plan,* January 2022,pg 36-38. https://detroitmi.gov/sites/detroitmi.localhost/files/2022-02/Detroit%20HMP2021%20FullPlan FINALDraftPublicPost 2.3 0.pdf

through NCEI records, such as heavy rain or snow melt, the city has experienced 2.96 flooding events per year since 1978.

¹²Most Recent Disaster

Prior to the June 2021 event, in August 2014, the City of Detroit had an unusually extreme amount of rainfall that created flood conditions in the Metropolitan Detroit area. The National Weather Service say that the total of 4.57 inches of rain that fell for the day is the second heaviest calendar-day rainfall on record in Detroit, after the 4.74-inch rainfall of July 31, 1925. The flooding closed major freeways, hospitals, businesses, schools and government offices. This storm has been categorized by some weather experts as a 100-year type of event. Almost 10 billion gallons of sewer overflows poured into southeast Michigan's waters in the historic August flooding, according to a Detroit Free Press review of data from the Michigan Department of Environmental, Great Lakes and Energy. More recently, FEMA announced that federal disaster assistance has been made available to the state of Michigan to supplement recovery efforts in the areas affected by severe storms, tornadoes and flooding from Aug. 24-26, 2023.

Conclusion of Mitigation Needs Assessment

This Mitigation Needs Assessment makes it clear that historically, flooding has been a major hazard for the City of Detroit. By characterizing the hazard in terms of its frequency and the City's vulnerability, the City can draw on this needs assessment and the HMP to identify current and future flood hazards throughout the City of Detroit and target CDBG-DR funds toward cost-effective solutions to mitigate flooding over the long term. In addition, this assessment further supports proposed CDBG-DR mitigation activities undertaken as part of this allocation so that, at a minimum, they do not exacerbate hazards but rather serve to lessen their impacts.

Mitigation Activities

The City of Detroit's mitigation project will increase resilience to disasters and reduce or eliminate the long-term risk of loss of life, injury, damage to and loss of property, and suffering and hardship by lessening the impact of future disasters. Incorporation of these measures also reduces costs in recovering from future disasters. Mitigation measures that are not incorporated into those rebuilding activities must be a necessary expense related to disaster

¹² Detroit Office of Homeland Security & Emergency Management. *City of Detroit Hazard Mitigation Plan*, January 2022. Pg.40-42. https://detroitmi.gov/sites/detroitmi.localhost/files/2022-02/Detroit%20HMP2021%20FullPlan FINALDraftPublicPost 2.3 0.pdf

relief, long-term recovery, and restoration of infrastructure, housing, or economic revitalization that responds to declared disaster FEMA-4607-DR-MI.

The City of Detroit mitigation activity will support long-term plans put in place by local and regional communities that promote the future well-being of these damaged areas by the hardening of homes public infrastructure and public facilities so that communities withstand future disasters. The City of Detroit will coordinate with other local and regional planning efforts to leverage those efforts as much as possible. The City of Detroit is proposing to construct protective infrastructure and public facilities improvements as its mitigation activities. This activity will help prevent future impacts from flooding.

IV. General Requirements

a. Citizen Participation

Per the applicable Federal Register Notice 6326-N-01 and 6368-N-01for FEMA disaster #4607, in order to permit a more streamlined process and ensure disaster recovery grants are awarded in a timely manner, HUD has waived requirements at 24 CFR 91.105(b) through (d) and replaced them with requirements found in Appendix B: Consolidated Notice III D "Citizen Participation Requirements".

In addition, in order to ensure disaster recovery grants are awarded in a timely manner, the City of Detroit is waiving its requirements in its Citizen Participation policy found at #6 (Consideration of Public Comments) #9 (Publication of the Consolidated Plan, Annual Action Plan and Performance Reports) #10 (Public Hearings on the Consolidated and Action Plan), #11 (public Comment Period on the Proposed Consolidated and Action Plan) #12 (Substantial Amendments) for the CDBG-DR grant and is replacing them with the requirements below that align with the Citizen Participation Requirements in the Consolidated Notice.

Publication of the Action Plan and Opportunity for Public Comment:

Comments and opinions on the proposed CDBG-DR Action Plan will be considered by the City when preparing the final Action Plan. A summary of comments and views received will be attached to the final plan. A summary of the reasons for not accepting opinions or views not included in the plan will also be attached to the final plan. A draft will be available on the City's Disaster Recovery website.

Citizens can provide comments by using the following methods:

- Via telephone: 1-313-224-6380, Hours: Monday to Friday from 8:30 am-4:30 pm
- Via email at: Disasterrecovery@detroitmi.gov

In writing at: Housing & Revitalization Department, Disaster Recovery Team, 2
 Woodward Ave, Ste. 908, Detroit MI, 48226

Publication of the CDBG-DR Action Plan:

The City will publish a summary of the proposed CDBG-DR Action Plan on the City's Disaster Recovery website. This summary will be a prominent posting and will describe the contents and purpose of the action plan. Copies of the complete proposed plan will be available in the offices of the Housing and Revitalization Department and on the City's website.

Public Hearings on the CDBG-DR Action Plan:

The City will follow the requirements of the City of Detroit Community Outreach Ordinance as applicable or hold at least one public hearing to obtain citizen views and to respond to proposals and questions on the Action Plan per the requirements of the Consolidated Notice. Public hearings may be held virtually. If more than one public hearing is held in person, the City will hold each hearing in a different location that promotes geographic balance and maximum accessibility.

Notice of these hearings will be published on the City's Disaster Recover website at least one (1) day prior to the start of the public comment period, and the City will utilize one or more of the following methods of communication to inform residents such as: electronic mailings, press releases, statements by public officials, media advertisements, public service announcements and/or contacts with neighborhood organizations through the City Department of Neighborhoods.

The City will hold these hearings at locations that are physically accessible to persons with disabilities. The City will make arrangements for the participation of persons with special needs and for non-English speaking residents if a significant number of such persons are expected to participate, or if such persons give reasonable notice of their intent to attend.

Meetings

The city will provide citizens with reasonable and timely access to local meetings on CDBG-DR Action Plan related matters. In many cases, public notice of these meetings will be given using the methods described in the above public hearing section.

Application Status

The City will provide multiple methods of communication, such as websites, phone number, email address, fax number, or other means to provide applicants for recovery assistance with timely information to determine the status of their application.

Publication of the Public Action Plan

The City will publish the proposed Public Action Plan, amendments and public comment on the City disaster recovery website. Citizens, and other interested parties will have a reasonable opportunity to review the plan or substantial amendment.

Outreach and Engagement

The City of Detroit will hold 2 virtual public meetings, Citizens will be notified through the Housing and Revitalization Department's GovDelivery email, social media public notice, media advertisements and through the City of Detroit's Department of Neighborhoods. The city will work with Civil Rights Inclusion Opportunity (CRIO) to provide LEP services, including ASL and translation services at all meetings.

In the original development of this disaster recovery action plan, the City of Detroit consulted with disaster-affected citizens in the most impacted areas in Districts 4,6,7, stakeholders like Jefferson East Inc., Midwest Council, and Chadsey Condon, local governments such as the City of Dearborn and the State of Michigan, and other affected parties in the surrounding geographic area to ensure consistency of disaster impacts identified in the plan, and that the plan and planning process was comprehensive and inclusive.

In addition to the activities above, the City of Detroit will publish the action plan on the City of Detroit's Disaster Recovery webpage for a 30-day public comment period. Citizens will be encouraged to present their comments and opinions on the proposed plan at the public hearing, or by mail, email, or telephone directed to the offices of the Housing and Revitalization Department. Citizens will be notified via email blast at GovDelivery and Department of Neighborhoods list servs, social media outlets, and public service announcements. The City of Detroit will ensure that all citizens have equal access to information, including persons with disabilities and limited English proficiency (LEP).

Comments and opinions on the proposed action plan will be considered by the city when preparing the final action plan. A summary of comments and views received will be attached to the final plan. A summary of the reasons for not accepting opinions or views not included in the plan will also be attached to the final plan. A draft will be available on the City's website. Citizens can provide comments via email at disasterrecovery@detroitmi.gov. For more information, citizens can refer to the City of Detroit's Citizen Participation plan at: https://detroitmi.gov/departments/housing-and-revitalization-department/disaster-recovery

Public Hearings

The City of Detroit will hold two virtual city-wide public hearings to inform residents on the draft CDBG-DR action plan after being posted on the disaster recovery website. The City will post a notice of public hearings on the City's CDBG-DR website. Public hearings will be held at a time convenient to potential and actual beneficiaries, and with accommodations for persons with disabilities or limited English proficiency (LEP).

Complaints

The city will respond to written complaints related to the CDBG-DR Action plan and substantial amendments in a timely manner. Complaints are encouraged to be submitted via email at detroitmi.gov but may also be submitted via telephone at 313-224-6380 or by mail to:

City of Detroit

2 Woodward Ave.

Suite 908. Housing and Revitalization Department (HRD)

Detroit, MI 48237.

Formal complaints may be made in person at public meetings and hearings, by mail, email and by telephone to the offices of the Housing and Revitalization Department (HRD). Response to written complaints will be made in writing within 30 days, where practical. Persons with complaints will be encouraged to put such complaints in writing with appropriate documentation. Informal complaints may be oral complaints at public hearings, meetings, and by telephone. When possible, City staff will try to respond orally to such complaints immediately. In some instances, people making oral complaints will be asked to put the complaint in writing with appropriate documentation. In other instances, the City has and will respond within 30 working days either orally or in writing as appropriate and convenient.

Owners of property assisted with CDBG-DR funds will also be provided with opportunities to appeal the quality of work on their properties. The CDBG-DR Program Manager or their designee will review the appeal, and then either approve or deny the appeal. The owner will be notified in writing of the decision made within 30 days of the appeal. If the owner is not satisfied with the decision, the appeal is escalated to the Director of the Housing and Revitalization Department, where the Director has the final say. There's a limited time to respond to the appeal and all responses are provided in writing.

A record of each filed complaint or appeal is kept in an information file. When a complaint or appeal is filed, HRD will respond to the complainant or appellant within 30 business days where

practicable. For expediency, HRD will utilize telephone communication as the primary method of contact, email and postmarked letters will be used as necessary to document conversations and transmit documentation. Information about the right and how to file a complaint shall be printed on all program applications, guidelines, and HRD's public website for CDBG-DR in all local languages, as appropriate and reasonable. Procedures for appealing an HRD decision on a complaint shall be provided to complainants in writing as part of the complaint response.

b. Public Website

In accordance with Federal Register Vol. 87, No. 100, the City of Detroit must have procedures to maintain a comprehensive public website that permits individuals and entities awaiting assistance and the public to see how all grant funds are used and administered. As a result of CDBG-DR funds being appropriated, the city has created a separate CDBG-DR webpage https://detroitmi.gov/departments/housing-and-revitalization-department/disaster-recovery.

The City's CDBG-DR webpage will be updated on a regular basis (at minimum, quarterly) in accordance with established procedures and standards so that it will contain links to information regarding the use and management of grant funds. Links to all action plans and action plan amendments, performance reports, citizen participation notices, and program information for activities described in the action plan. Contracts and procurement actions that do not exceed the federal micro-purchase threshold, as defined in 2 CFR 200.1, are not required to be posted to the City's website.

To ensure meaningful access to the CDBG-DR programs and activities by LEP persons, including individuals from underserved communities, the City will make all documents accessible to persons with disabilities and those with limited English proficiency (LEP) available to the public upon request.

c. Amendments

A substantial amendment to the Action Plan will follow the same procedures for publication as the original Action Plan in accordance with the city's Citizen Participation Plan. All amendments, both substantial and non-substantial, will be posted on the city's CDBG-DR website. The beginning of every amendment will include a section that identifies the content that is being added, deleted, or changed. In addition, this section will include a revised budget allocation table that reflects the entirety of all funds and will clearly illustrate the movement or reallocation of program funding. The city's most recent version of the entire Action Plan will be accessible for reviewing as a single document at any given time.

Substantial Amendment

When a substantial amendment to the action plan is being considered, a notice will be published on the City's website and distributed via GovDelivery and Department of Neighborhoods list servs and social media outlets, in adherence with ADA and LEP requirements, that the city intends to amend the action plan. This notice will describe the amendment and indicate how citizens may comment on it. A period of at least 30 days of the posting will be provided for citizens to comment on the amendment before it is an implemented substantial amendment. The City will consider, review, and respond to all public comments and views received on proposed substantial amendments and submit to HUD for approval. A summary of these comments and views will be attached to the to the substantial amendment. If comments and views are not accepted, the reasons for not accepting them will be summarized and attached to the substantial amendment.

At a minimum, the following modifications will constitute a substantial amendment:

- A change in program benefit or eligibility criteria.
- the addition or deletion of an activity.
- a proposed reduction in the overall benefit requirement, or
- the allocation or reallocation of more than \$3 million from one major program area to another (the four major program areas area Housing, Infrastructure, Economic Development and Planning)

Non-Substantial Amendment

Although non substantial amendments do not require HUD's approval or seek public comment to become effective, the City will notify HUD of any plans to make an amendment that is not substantial. The City will notify HUD five (5) business days before the change is effective.

The city understands that the DRGR system must approve the amendment to change the status of the Public Action Plan to "reviewed and approved." The DRGR system will automatically approve the amendment by the fifth day, if not completed by HUD sooner.

d. Displacements of Persons and Other Entities

The City of Detroit does not anticipate the proposed activities in this Action Plan resulting in the displacement of persons or other entities. In the event that any CDBG-DR activities displace persons or entities, The City of Detroit will minimize displacement of persons or entities as a result of the implementation of CDBG-DR projects by ensuring that all CDBG-DR programs are administered in accordance with the Uniform Relocation Assistance and Real Property Acquisition Policies Act (URA) of 1970, as amended (49 CFR Part 24) and the implementing regulations at 24 CFR Part 570.496(a). All subrecipients will be required to demonstrate that

they have adopted policies and procedures to minimize displacement in accordance with these regulations and will be monitored by the city to ensure compliance with URA.

Per Federal Register 87, Vol. 100, section II. D.7: CDBG-DR funds may not be used to support any Federal, state, or local projects that seek to use the power of eminent domain, unless eminent domain is employed only for a public use. For purposes of this paragraph, public use shall not be construed to include economic development that primarily benefits private entities. Any use of funds for mass transit, railroad, airport, seaport or highway projects, as well as utility projects which benefit or serve the general public including energy related, communication-related, water related, and wastewater-related infrastructure), other structures designated for use by the general public or which have other common-carrier or public-utility functions that serve the general public and are subject to regulation and oversight by the government, and projects for the removal of an immediate threat to public health and safety or brownfields as defined in the Small Business Liability Relief and Brownfields Revitalization Act (Pub. L. 107–118) shall be considered a public use for purposes of eminent domain.

e. Protection of People & Property

The City of Detroit will implement activities that will ensure high quality, durability, energy efficiency, sustainability, and mold resistance. The City will adopt and enforce modern and resilient building codes that mitigate hazard risk from flooding and comply with Green Building standards.

Elevation Standards

The City of Detroit, where applicable, will adhere to the provisions recognized under the City of Detroit's Specific Flood Elevation Standards and flood hazard reduction (Section 50.14-528-529). Provisions for new construction and substantial improvements of residential and non-residential structures in all flood hazard areas must have the lowest floor, including the basement, elevated to or above the base flood level; or be constructed so that the structure below base flood level together with attendant utility and sanitary facilities, is watertight with walls substantially impermeable to the passage of water and with structural components having the capability of resisting hydrostatic and hydrodynamic loads and effects of buoyancy. These codes recognize that the most recent base flood elevation data received from Federal Emergency Management Agency shall take precedence over data from other sources. Mixeduse structures with no dwelling units and no residents must be elevated or floodproofed up to at least two feet above base flood elevation. The average cost associated with elevating structures is:

• To raise an existing home approximately 36" and install a flood proofed and vented foundation would be \$45 per square foot x number of floors, limit 3. No basement.

- To raise an existing home approximately 36"and install a flood proof pier supports with skirting would be \$30 per square foot x number of floors, limit 3. No basement.
- New construction with flood proofing and vented foundation \$6.50 per square foot for each 1 foot of elevation above finish grade. No basement.
- New construction with piers and skirting \$4 per square foot for each 1 foot of elevation above finish grade. No basement.

Flood Insurance Requirements

The City of Detroit may not provide disaster assistance for the repair, replacement, or restoration of a property to a person who has received federal flood disaster assistance that was conditioned on obtaining flood insurance and then that person failed to obtain or allowed their flood insurance to lapse for the property.

The City of Detroit is prohibited by HUD from providing CDBG-DR assistance for the rehabilitation or reconstruction of a house if:

- 1. The combined household income is greater than 120% AMI,
- 2. The property was in a floodplain at the time of the disaster, and
- 3. The property owner did not maintain flood insurance on the damaged property.

Construction Standards

The City of Detroit will require quality inspections and code compliance inspections on all projects and places an emphasis on high-quality, durable, sustainable, and energy efficient construction methods and materials. Site inspections will be required on all projects to ensure quality and compliance with building codes.

The City will meet construction standards on all rehabilitation, reconstruction, or new construction activities found in the Consolidated Notice (II.B.2.a through II.B.2.d) as applicable to the proposed activities.

Contractor Standards

The City of Detroit will follow general labor standards provisions when applicable, which indicates that the Contractor shall require and monitor all construction work for compliance with all applicable Federal Labor Standards, as described in the clauses found in the regulations at 2 CFR 200 and shall report any noncompliance to the HRD, as required by Federal regulations.

The City shall require that all necessary contract language required by the regulations at 2 CFR 200 and (2) by City of Detroit Executive Order 2016-1 be included in all construction contracts and subcontracts for construction performed under this Agreement. If the Contractor should

directly employ workers on actual construction, the Contractor shall comply with (1) all Federal labor standards applicable to the employment of such workers; and (2) City of Detroit Executive Order 2016-1.

The Contractor shall monitor all construction work performed under their Agreement or performed under the supervision and/or control of the Contractor for compliance with all applicable Federal Labor Standards, including those described at 2 CFR 200 and shall comply and/or require compliance with City of Detroit Executive Order 2016-1, and shall report any noncompliance with said Federal requirements and with said Executive Order 2016-1 to the HRD.

The City of Detroit will require a warranty period post-construction with a formal notification to beneficiaries on a periodic basis. The City intends to issue a notice to homeowners halfway during warranty period (6 months from the date of final inspection) and one month prior to the expiration of the warranty. The City will also provide opportunities to appeal the quality of work on their properties. For the contractor to receive final payment, the property owner will be required to sign off on a completion of work form that states that all work has been performed in accordance with the construction contract to their satisfaction.

The City follows HUD guidelines for cost reasonableness. Costs are considered 'reasonable' if they do not exceed what a prudent person would incur under similar circumstances. All costs must pass the 'rational person' test by meeting all the following criteria:

- 1. The cost is recognized as ordinary and necessary for the operation of the project
- 2. The cost is in accordance with market prices for comparable goods or services as evidenced by cost estimates and documentation.
- 3. The individuals responsible for incurring the cost acted with prudence and for the benefit of the organization and its activities
- 4. The cost has been incurred after following the established practices of the organization, in accordance with the terms and conditions of the award.

Contractors selected under the CDBG-DR program will make every effort to provide opportunities to low and very-low-income persons by providing resources and information to notify Section 3 individuals and businesses of opportunities in the community. The City of Detroit will report Section 3 accomplishments in the Disaster Recovery Grant Reporting (DRGR) system.

Preparedness, Mitigation, and Resiliency

Resilience is defined as a community's ability to minimize damage and recover quickly from extreme events and changing conditions, including natural hazards risk. The City of Detroit will implement activities that will ensure high quality, durability, energy efficiency, sustainability, and mold resistance. The City will adopt and enforce modern and resilient building codes that

mitigate hazard risk from flooding and comply with Green Building standards. All newly constructed buildings must meet all city building codes, standards, and ordinances. All new construction of residential buildings or replacement and/or reconstruction of substantially damaged buildings will incorporate Green Building Standards.

The City of Detroit proposes a planning effort that will integrate the creation of coordinated preparedness plans by hazard for City operations and communication. The goal is to reduce the long-term impacts of climate change by identifying extreme weather exposure and vulnerabilities and develop preparedness and adaptation guidance, actions and policies. As these events become more frequent, city operations, businesses and residents will need to be better prepared and adapt to withstand these new climate conditions.

Broadband Infrastructure in Housing

In the event that the City of Detroit does substantial rehabilitation or new construction of a building with more than four (4) rental units, they will include installation of broadband infrastructure, except when: the location of the new construction or substantial rehabilitation makes the broadband infrastructure infeasible, the cost of installing broadband infrastructure would result in a fundamental alteration in the nature of its program or activity or in an undue financial burden, or the structure of the housing to be substantially rehabilitated makes installation of broadband infrastructure infeasible.

Cost Effectiveness

A demonstrable hardship is a substantial change in an Applicant's situation that prohibits or severely affects their ability to provide a minimal standard of living or the necessities of life including food, housing, clothing, and transportation without causing economic distress well beyond mere inconvenience as shown by objective evidence. The City of Detroit will define "demonstrable hardship" and "not suitable for rehabilitation" as they relate to recovery programs in the policies and procedures associated with the use of the city's CDBG-DR funds as they relate to each program.

The City of Detroit will adopt policies and procedures that communicate how it will analyze the circumstances under which an exception is needed, and the amount of assistance necessary and reasonable.

Duplication of Benefits

A duplication of benefits, as defined by the Stafford Act, occurs when a person, household, business, government, or other entity receives financial assistance from multiple sources for the same purpose, and the total assistance received for that purpose is more than the total need for assistance. The City of Detroit will comply with Section 312 of Stafford Act, as

amended by the Disaster Recovery Reform Act of 2018 (DRRA), and the OMB Cost Principles within 2 CFR § 200 that requires all costs to be "necessary and reasonable" for the performance of the Federal award, ensuring that all activities aid a person or entity only to the extent that the person or entity has a disaster recovery need that has not been fully met.

The city is required to develop and maintain adequate procedures to prevent a duplication of benefits that address (individually or collectively) each activity or program. The City's policy includes, at a minimum: (1) a requirement that any person or entity receiving CDBG-DR assistance must agree to repay assistance that is determined to be duplicative; and (2) a method of assessing whether the use of CDBG-DR funds will duplicate financial assistance that is already received or is likely to be received by acting reasonably by evaluating need and the resources available to meet that need.

HRD's policy "Community Development Block Grant Coronavirus (CDBG-CV) and Disaster Recovery (CDBG-DR) Duplication of Benefits Policy" is available on its CDBG-DR Webpage https://detroitmi.gov/departments/housing-and-revitalization-department/disaster-recovery for review.

The policy requires all applicants receiving CDBG-DR assistance to execute a Duplication of Benefits Affidavit as part of the application process, including detailed information about all sources of recovery assistance received, or available to be received, as applicable. Applications are reviewed by the City or its designated representative to calculate potential DOB and alter the amount of assistance based on DOB. HRD will also assess the funding available to the City for recovery activities on a regular basis to ensure that a duplication of benefits does not occur after assistance has been delivered. HRD will perform assistance checks on a sample of beneficiary's and partners no more than a year after assistance was provided.

In instances where a potential/actual duplication of benefits is identified after the award of funds and the execution of an agreement, the City of Detroit will terminate the agreement and no further disbursement of funds for the duplicated activities. The City may update this policy as additional guidance is received by HUD. If a duplication of benefits arises in the duration of the agreement, the City of Detroit will adhere to the guidelines set forth in the Stafford Act (chapter 37 of title 31) for the recapturing of funds.

V. Grantee Proposed Use of Funds

Overview

The City of Detroit is the lead agency and responsible entity for administering \$95,228,000.00 in CDBG-DR funds allocated for disaster recovery. The City of Detroit intends to implement and carry out programs for housing, infrastructure and public facilities, and planning.

a. Program Budget

Program Category	Project	1 st Appropriation Pub. Law	2 nd Appropriation Pub. Law	Total Budget	% of Allocation	National Objective	Estimated Outcome
Housing Housing Recovery and Protection Program	Private Sewer Repair Program (formerly BBPP)	\$43,211,450		\$43,211,450	45%	LMH	1000-1500 Households
24 CFR 270.208(a)(3) – Activities benefitting Low-to moderate income persons (Housing LMH)	Affordable Rental Housing Development Program	\$2,488,000	\$14,846,150	\$17,334,150	18%	LMH	TBD
Infrastructure Public Facilities	Emergency Shelter Rehabilitation		\$15,000,000	\$15,000,000	16%	LMC	TBD
Mitigation Infrastructure Public Facilities	Emergency Shelter Rehabilitation		\$3,000,000 MIT	\$3,000,000	3%	LMC	TBD
Mitigation Infrastructure	Protective Infrastructure	\$7,512,000	\$1,909,000	\$9,421,000	10%	LMA	N/A
Admin	Admin	\$2,879,550	\$1,881,850	\$4,761,400	5%		N/A
Planning	Planning	\$1,500,000	\$1,000,000	\$2,500,000	3%		N/A
TOTAL		\$57,591,000	\$37,637,000	\$95,228,000			

Connection to Unmet Needs

As required by the FRN FR-6326-N-01 and FRN FR-6368-N-01 the City of Detroit will allocate at least 80 percent of the funds to address unmet needs for HUD-identified "most impacted and distressed" areas which equates too city-wide. To meet the overall benefit requirement, The City of Detroit has established prioritization criteria for each program area. Through these criteria, the City of Detroit will ensure that at least 70 percent of all funds area expended for projects and activities that benefit low-and moderate-income households.

The City of Detroit completed a disaster impact and unmet needs assessment to identify the impacts and long-term needs. The assessment of more than 87 million unmet needs among housing, infrastructure, and economic revitalization. Therefore, the City proposes activities that aligned with accessible funding and activities closest to the impacts of the disaster. Based on the calculation of unmet needs provided by HUD utilizing FEMA data, 75% of the total unmet need for Detroit for the disaster equated to unmet Housing needs. That assessment correlated to the amount of FEMA Individual Assistance Claims and SBA Claims received because of the

disaster, as well as logged complaints from DWSD. The City of Detroit has identified housing, infrastructure and public facilities, and mitigation and resiliency planning activities as key activities for addressing unmet need.

Prior to the storm, affordable housing stock in Detroit was limited. The disaster exacerbated the already inadequate inventory of affordable rental housing and couple with the current economic conditions, CDBG-DR funds are needed to replace and develop new affordable housing. To address the remaining unmet need for additional affordable housing units, the City of Detroit will undertake affordable housing development and preservation activities. The City of Detroit is proposing to allocate \$60.5 million to housing related activities.

To ensure infrastructure and public facilities projects have the resources needed, this plan proposes allocating \$27.4 million to the program for projects in HUD Most Impacted Distressed Area. Public facility improvements will implement resiliency measures to safeguard Emergency Shelters against future storm events and protect vulnerable populations. Infrastructure improvements that mitigate the risk of future disasters will also be undertaken within the public facility projects.

The City of Detroit proposed protective infrastructure in the Jefferson Chalmers neighborhood as the mitigation activity. This activity would reduce the number of homes in the floodplain zone, preventing future impacts from flooding and lake fluctuation levels and allow homeowners to be eligible for federal funding without needing flood insurance. Regular homeowners' insurance already presents a cost burden to many Detroit residents, flood insurance requirements present an even larger cost burden, creating additional barriers to federal assistance for low-to moderate income households. However, during the public comment period, residents of the Jefferson- Chalmers neighborhood overwhelmingly opposed this activity. Therefore, this activity is being suspended. Activities will be identified at a later date for the flood protection infrastructure.

The City of Detroit will continue to evaluate information related to the unmet needs of infrastructure and collaborate with municipal partners and other stakeholders to assess the feasibility of CDBG-DR programs to support infrastructure improvements. Consequently, an infrastructure program could be incorporated into the Action Plan through a substantial amendment.

Leveraging Funds

The City of Detroit anticipates leveraging CDBG-DR funds with FEMA Hazard Mitigation and American Rescue Plan Act (ARPA) funds to assist the Jefferson Chalmers neighborhood, and potentially other residents who live in the Most Impacted Neighborhoods who do not meet the eligibility requirements of CDBG-DR. The City was awarded FEMA Building Resilient Infrastructure and Communities (BRIC) funding for infrastructure projects to generate the most effective and comprehensive recovery. In addition, the City was awarded grants from the State

of Michigan Emergency Management and Homeland Security, Environmental, Great Lakes, Energy (EGLE), and Environmental Protection Agency (EPA). The affordable housing program will leverage State and other funding sources brought to the project by developers to create affordable rental units.

Program Partners

The City of Detroit's Housing and Revitalization Department (HRD) will be partnering with the Detroit Water and Sewerage Department to administer the CDBG-DR funds specifically for the Private Sewer Repair Program. The City anticipates working with non-profit partners in targeted neighborhoods to get resources about how to access the funds out to residents. For rental housing, the City will collaborate with Developers. For public facility rehabilitation, HRD will continue to work with its homelessness Subrecipients.

Distribution of Funds

The level of need is significantly greater than the amount of funding available. Therefore, the City proposes activities that aligned with accessible funding and activities closest to the impacts of the disaster. The City estimates that approximately 30,000 households experienced water in basements or other storm related impacts. The City, through HRD, anticipates delivering the proposed activities in coordination with DWSD. The primary objective of this plan is to serve income eligible homeowners in most impacted neighborhoods by assisting with eligible home repairs that have a tie back to the disaster and create the greatest impact.

Program Income

The City does not expect to receive any program income from the activities proposed in this plan. If any program income or repayments are received, the City will follow its currently adopted processes to properly identify the source of income and related allocation (CDBG, CDBG-DR, CDBG-CV etc.), receipt the income in the proper HUD reporting system, and re-use the income for activities eligible under the given source of income. Program income received after the close out of the allocation will be used in accordance with CDBG Entitlement funds, according to the Consolidated Notice.

Resale or Recapture

Assistance to eligible homeowners will be provided in the form of a grant, and therefore does not trigger any recapture or resale provisions.

However, property owners applying with eligible tenants will be subject to a recapture provision. This means that there will be repayments due on a descending scale if the property

owner fails to meet program requirements or sells or transfers the property within the 5-year loan period. For example, if a property owner receives \$10,000 in assistance, approximately \$166.67 of that loan will be forgiven each month over the 5-year loan period (\$10,000/60 months). However, if the property owner decides to sell before the loan period ends, or fails to meet program requirements, for example at month 30, then the remaining balance of the loan (\$5,000) is due to the City. The City will place a mortgage on the property for the 5-year period which will be filed with the Wayne County Register of Deeds to ensure compliance. The mortgage agreement shall be signed at closing and a lien shall remain on the property for the full term of the Affordability Period.

b. Program DetailsHousing Program(s)

Program	Proposed Budget	Benefits to MID Areas	Mitigation Funding
Private Sewer Repair Program	\$43,211,450	\$43,211,450	\$0
Affordable Rental Housing Development Program	\$17,334,150	17,334,150	\$0

Private Sewer Repair Program

Program Description

The City will make grants available to eligible homeowners and will make forgivable loans available to property owners renting to eligible tenants. Maximum assistance per household shall not exceed \$30,000 (except in instances where the City may find it necessary to provide an exception on a case-by-case basis as outlined in its CDBG-DR program policies and procedures).

All applicants must meet the following eligibility requirements:

- Households applying must be at or below 80% of the Area Median Income (AMI) as determined annually by HUD.
- Applicants must live in a single-family residential structure (1-4 units).
- Households must be able to demonstrate impact (tie-back) from the June 25-26, 2021, flood event.
- The property must be in one of the following 22 neighborhoods in the designated most impacted City Council districts:

- District 4: Cornerstone Village, Morningside, Chandler Park, Fox Creek, Riverbend, West End
- District 6: Midwest, Chadsey-Condon, Claytown, North Corktown, Michigan-Martin
- District 7: Aviation Sub, Garden View, Plymouth-I96, Plymouth-Hubell, Paveway, We Care Community, Fiskhorn, Joy-Schaefer, Warrendale, Warren Ave Community, Barton-McFarland
- The property cannot be in a floodplain.
- Applicants must be able to demonstrate that there is no duplication of benefits (see Section IV of this Action Plan – Duplication of Benefits for more information).

In addition, applicants who meet the eligibility requirements above will be prioritized based on the following criteria:

- Households needing private lateral sewer repairs or replacement will be served first.
- Households impacted by additional flood events (specifically August 2014, as well as July and August 2021) will be prioritized over other applicants.

Assistance provided to rental properties will be treated as a 60-month deferred payment loan from HRD to the property owner, meaning repayment is deferred for 5 years. The loan will be secured through a mortgage and note placed on the address being assisted. There will be repayments due on a descending scale if the owner fails to meet program requirements or sells or transfers the property within the 5-year loan period. If the program requirements are met for the 5-year period, the loan will be considered 100% satisfied, and the loan will be forgiven. Program requirements include:

- Property must be registered with the City of Detroit Buildings, Safety, Engineering and Environmental Department (BSEED).
- At least 51% of the tenants must be low to moderate income and be at or below 80%
 AMI (if two units, one must be rented to a LMI households).
- If the unit(s) are vacated during the 5-year period, the property owner must market to low-to moderate income tenants during the 5-year period (HRD may review annually, and landlords will be required to provide marketing materials to HRD as documentation).

The City will use CDBG-DR funds to run a closed-circuit television inspection (CCTV) of the private lateral sewer service line, and if needed, repair or replace private lateral sewer service lines and install new backwater valves. Funding will also be used to replace furnaces or hot water heaters damaged by the flood on a case-by-case basis. Funding may also be used to sanitize and remediate mold in basements caused by the flooding on a case-by-case basis.

Affordable Rental Housing Development Program

Program Description

This program will provide funding for the rehabilitation of affordable single-family rental housing (less than 4 units) and the development of new, affordable multi-family rental housing units. New construction of rental units under this program is limited to large scale multi-family rental properties (5 units or more). Affordable units will be made available to low-mod income individuals and families at or below 80% AMI. Projects funded through this program will provide affordable housing units which addresses the current lack of affordable rental units as a direct and indirect result of the disaster.

Activities funded under this program may include:

- Rehabilitation of Multi-family rental housing (5 units or more).
- New Construction of Multi-family rental housing (5 units or more).
- Rehabilitation of Rental Housing (less than 4 units), to assist small scale landlords bring the single-family rental units into compliance with the City's rental ordinance.

Eligible applicants may include:

- Non-profit or for-profit developers,
- Subrecipients
- Detroit Landlords owning Single-family rental units (less than 4 units)

All newly constructed or rehabilitated housing units must incorporate disaster resilience measures. Measures aim to reduce impacts of future disasters and increase long-term affordability of the housing units.

The Consolidated Notice establishes the HOME Investment Partnerships Program (HOME) as a minimum standard for affordability. The City will also use HOME rent limits.

The City will announce the specific projects and selection criteria for this program through a substantial amendment. The city will publish affordable rents in the program guidelines.

Buyout Program(s)

No buyout programs are being proposed at this time.

Infrastructure and Public Facilities Program(s)

Activity	Proposed Budget	Estimated Benefits to MID Areas	Estimated Mitigation Funding
Protective Infrastructure	\$9,412,000	\$9,412,000	\$9,412,000
Public Facilities – Emergency Shelter Rehabilitation	\$18,000,000	\$18,000,000	\$3,000,000

Infrastructure

The City of Detroit proposes funding Infrastructure projects that will carry out eligible improvements or repairs to publicly owned physical assets that are designed to provide or support services to the public. The City has been actively seeking ways to meet the recovery needs and prioritize the maintenance and construction of resilient public infrastructure assets in the stormwater sector.

All CDBG-DR funded infrastructure projects will be designed and constructed to withstand extreme weather events and the impacts of climate change. Infrastructure projects undertaken through CDBG-DR will be focused on reducing the risks associated with high flood water and storm surge by including engineered or non-engineered solutions to retain, detain, divert, or convey excess water to lower the risk of flooding.

Infrastructure project will align with other planned federal, state, or local capital improvements and infrastructure development efforts, and will work to foster the potential for additional infrastructure funding from multiple sources, local capital improvement projects in planning, and the potential for private investment.

Mitigation funds make up the total infrastructure budget and will be used to support improvements to infrastructure that may or may not been impacted by disaster. Mitigation improvements will aim to create more resilient infrastructure systems and increase the city's ability to ensure continuous operation of indispensable services during a future hazard event.

An amendment will be made once the activities have been selected.

Public Facilities - Emergency Shelter Rehabilitation

Program Description

This program will award funds to eligible projects within the HUD identified MID area to address unmet recovery needs associated with public facilities. The grant funds will allow recipients to make improvements to public facilities that will directly benefit vulnerable populations. The program defines public facilities as projects that improve emergency shelters owned by non-profits that are open to the public and receive referrals from the Detroit's Coordinated Assessment Model (CAM). Funding and Program guidelines will further define eligible projects for applicants.

Projects funded through this program will be required to address remaining direct and indirect impacts in HUD and identified MIDs. Projects may also address risks from future potential disasters with integration of mitigation measures and strategies included in project activities.

Eligibility

- Facilities include homeless shelters and emergency shelters.
- Renovation can include major rehabilitation or building conversion. The building must be owned by a private nonprofit organization.

Method of Distribution

The City of Detroit will make funds available through Notice of Funding Availability (NOFA) to award funds to eligible projects. Emergency Shelter Public Facilities grants will be awarded to eligible applicants for eligible activities based on a competitive application process to the extent that funds are available. Applicants will be notified through direct emailing and by NOFAs posted on the City's CDBG-DR website. Activities funded under this project may address an unmet recovery need or a mitigation need.

Mitigation funds are included in the public facilities budget and will be used to support improvements to facilities that were not directly impacted by the flood event.

Economic Revitalization Program(s)

No economic revitalization programs are being proposed at this time.

Public Services Program(s)

No public services programs are being proposed at this time.

Mitigation Program(s)

As mitigation activities, The City proposing funding infrastructure and public facilities projects which will increase resilience to disasters or eliminate the long-term risk of loss of life, injury, damage to and loss of property, and suffering and hardship by lessening the impact of future disasters. The projects will mitigate flood damage by improving flood protection and projects that will make the communities more resilient through projects such as improvements of public facilities. Incorporation of these measures also reduces costs in recovering from future disasters.

Planning Activities

All planning activities will directly benefit the HUD identified MID area which includes the entire City of Detroit. City of Detroit has also identified six planning efforts of community-wide benefit that are specifically included for funding in this Action Plan and are listed below:

<u>Projects</u>	<u>Budget</u>
Integrating Resiliency, Sustainability, Hazard Mitigation,	\$500,000
and Disaster Recovery into Detroit's Master Plan of Policies	
Extreme Weather and Adaptation Planning	\$450,000
Critical Facilities Adaptation Pre-Development Plan	\$400,000
Near East Side Jos. Campau Stormwater Study	\$220,000
Fischer Relief Stormwater Study	\$330,000
Meldrum Sewer Stormwater Study	\$50,000

Master Plan Policy: Resiliency, Sustainability, Hazard Mitigation, and Disaster Recovery

The CDBG-DR planning funds will fund resiliency planning and integration of the City's resiliency, sustainability, disaster recovery, and hazard mitigation efforts into the City's Master Plan of Policies, which is Detroit's comprehensive community development plan (42 U.S.C. 5305(a)(12). "Integrating hazard mitigation and resilience planning with recovery efforts will promote a more resilient and sustainable long-term recovery." (III.C.1.i.) The Master Plan of Policies creates comprehensive long-term policies that will guide all development and infrastructure investments in the city. The MPP is the city-wide plan that enables the City to rationally and effectively determine needs and opportunities, set long-term goals and short-

term objectives, and then devise programs and activities to meet these goals and objectives. (42 U.S.C. 5305(a)(12)

The City of Detroit will be leading the update to the Master Plan of Policies with community engagement, interdepartmental collaboration, and regional and statewide coordination with relevant agencies. The current Master Plan of Policies has an Environment & Energy Element, but does not comprehensively address resiliency, climate adaptation, or hazard mitigation. Integrating policies related to resiliency, sustainability, disaster recovery, and hazard mitigation into the Master Plan will ensure the City of Detroit's policies, regulations, and strategic investments related to future land-use, housing, development, parks and open space, vacant land utilization, and infrastructure investments are working together to make our communities more resilient against future disasters. The Master Plan will set long term goals for the future development of the City and will inform the five-year capital plan and short-term decision-making. This will allow the City to align infrastructure investments with other planned federal, state, or local capital improvements and infrastructure development efforts, and will work to foster the potential for additional infrastructure funding from multiple sources, including state and local capital improvement projects in planning, and the potential for private investment.

The Master Plan's Housing Element will align with the approved action plan and reflect the City's unmet needs, including policies and goals that:

- improve access to safe and healthy housing for low to moderate (LMI) people who otherwise do not have access to the resources to prevent the impacts of disasters such as these.
- advance equity and reduce barriers that residents may face when accessing federal funding.

By integrating resiliency, sustainability, disaster recovery, and hazard mitigation policies and goals into the Master Plan, the Land Use Element of the Master Plan will ensure land use decisions reflect responsible and safe standards to reduce future natural hazard risks. City-wide policies related to future development will incorporate policies to ensure high quality, durable, energy efficient, and sustainable building standards to mitigate hazard risk and comply with Green Building Standards.

The City of Detroit's mitigation policies will increase resilience to disasters and reduce or eliminate the long - term risk of loss of life, injury, damage to and loss of property, and suffering and hardship by lessening the impact of future disasters. Incorporation of these measures into the City-wide Master Plan of Policies also reduces costs in recovering from future disasters.

Extreme Weather and Adaption Planning

An Extreme Weather and Adaptation Plan will result in a framework and set of guidelines for preparedness and recovery by weather hazard for the City of Detroit. The goal of the plan is to reduce the long-term impacts of climate change by identifying extreme weather exposure and vulnerabilities and develop preparedness and adaptation guidance, actions and policies. As described in the Action Plan, Detroit's aging infrastructure and older housing stock exacerbates the devastating impacts of extreme weather events, particularly on vulnerable communities. As these events become more frequent, city operations, businesses and residents will need to be better prepared and adapt to withstand these new climate conditions. As described in the Action Plan, the flood events of 2021 resulted in devastating impacts and a series of unmet needs which the planning study will further study. For hazards, like flooding, that are challenging to mitigate, the best course of action is to prepare and adapt to improve recovery time and overall resilience. The planning effort will integrate the creation of coordinated preparedness plans by hazard for City operations and communication.

The planning effort will leverage existing plans and update them in accordance with best practices. The outcome of this effort is intended to operationalize the extreme weather responses through SOPs and communications that will safeguard those at risk and improve recovery time after an extreme event.

<u>Critical Facilities Adaptation Pre-Development Plan</u>

Funding to develop adaptation plans for critical facilities is intended to support the infrastructure and public services unmet need. Critical facilities play a major role during climate emergencies like the one experienced in 2021. The municipal infrastructure, including buildings that provide public services such as recreation services, are older and have not been fully adapted to withstand extreme weather events. The scope of work for this funding includes the assessment, planning and engineering designs to adapt approximately 5 buildings with solar energy and storage. Adapting these buildings to be able to have back up energy will ensure that these facilities can be fully or partially operational in case of a power outage.

Critical facilities were key in the recovery efforts from the floods that occurred in 2021. Recreational facilities and police precincts for example, served as points of distribution for clean-up kits and later as places for residents to fill out assistance forms and claims. Ensuring that these facilities can operate and have a reliable source of energy will ensure that they are available to provide critical services. Adapting these facilities is consistent with overall efforts for hazard mitigation and improve resiliency.

Near East Side Jos. Campau Stormwater Study

During the June 2021 storm event, the Jos. Campau drainage area experienced 5% to 20% of neighborhood basement backups. Just east of Jos. Campau, the far eastside neighborhoods experienced the greatest concentration of basement backups, ranging between 20% to 64% of

homes. The Jos Campau stormwater study would evaluate the reduction in stormwater entering the combined system, which would allow additional system capacity for the eastside neighborhoods, one of the greatest impacted neighborhoods. EGLE has identified the City of Detroit has a significantly overburdened community as the City's median average household income and/or taxable value is less than 125% of poverty level for a family of four (\$34,687) or the taxable value per capita for the community is less than \$15,200. The cost to treat stormwater at the GLWA WRRF is a high expenditure cost to the City that can be reduced by creating a storm sewer pipe network that direct discharges stormwater to the Detroit River instead of being treated at the GLWA WRRF. This cost saving would benefit the residents of the City of Detroit.

The preliminary engineering analysis will evaluate the impact to converting a combined relief sewer to a stormwater sewer within the district to reduce the stormwater from entering the combined system. The majority of the stormwater runoff will be redirected into the new storm sewer pipe network, improving the capacity of the local DWSD and GLWA combined system downstream of the project area. Additionally, the study will evaluate the water quality improvements to the Detroit River through CSO reductions and in-system surcharge reductions. The surcharge reductions will be checked in a modeling software and translated to basement backup risk reductions. The City is vulnerable to basement backups due to increased rainfall intensity and the limited capacity of the combined system pipe network. The project will be led by DWSD and closely coordinated with GLWA.

Fischer Relief Stormwater Study

During the June 2021 storm event, the Fischer Relief drainage area experienced 5% to 20% of neighborhood basement backups. Just east of Fischer Relief, the far eastside neighborhoods experienced the greatest concentration of basement backups, ranging between 20% to 64% of homes. The Fischer Relief stormwater study would evaluate the reduction in stormwater entering the combined system, which would allow additional system capacity for the eastside neighborhoods, one of the greatest impacted neighborhoods. EGLE has identified the City of Detroit has a significantly overburdened community as the City's median average household income and/or taxable value is less than 125% of poverty level for a family of four (\$34,687) or the taxable value per capita for the community is less than \$15,200. The cost to treat stormwater at the GLWA WRRF is a high expenditure cost to the city that can be reduced by creating a storm sewer pipe network that direct discharges stormwater to the Detroit River instead of being treated at the GLWA WRRF. This cost saving would benefit the residents of the City of Detroit.

The preliminary engineering analysis will evaluate the impact to converting a combined relief sewer to a stormwater sewer within the district to reduce the stormwater from entering the combined system. The majority of the stormwater runoff will be redirected into the new storm

sewer pipe network, improving the capacity of the local DWSD and GLWA combined system downstream of the project area. Additionally, the study will evaluate the water quality improvements to the Detroit River through CSO reductions and in-system surcharge reductions. The surcharge reductions will be checked in modeling software and translated to basement backup risk reductions. The City is vulnerable to basement backups due to increased rainfall intensity and the limited capacity of the combined system pipe network. The project will be led by DWSD and closely coordinated with GLWA.

Meldrum Sewer Stormwater Study

During the June 2021 storm event, the Meldrum drainage area experienced 5% to 11% of neighborhood basement backups. Just east of Meldrum, the far eastside neighborhoods experienced the greatest concentration of basement backups, ranging between 20% to 64% of homes. The Meldrum stormwater study would evaluate the reduction in stormwater entering the combined system, which would allow additional system capacity for the eastside neighborhoods, one of the greatest impacted neighborhoods. EGLE has defined the City of Detroit has a significantly overburdened community as the City's median average household income and taxable value is below a certain threshold. The cost to treat stormwater at the GLWA WRRF is a high expenditure cost to the city that can be reduced by creating a storm sewer pipe network that direct discharges stormwater to the Detroit River instead of being treated at the GLWA WRRF. This cost saving would benefit the residents of the City of Detroit.

The preliminary engineering analysis will evaluate the impact to creating a stormwater sewer within the district to reduce the stormwater from entering the combined system downstream of the Leib SDF diversion. The majority of the stormwater runoff will be redirected into a storm sewer pipe network, improving the capacity of the local DWSD and GLWA combined system downstream of the project area. Additionally, the study will evaluate the water quality improvements to the Detroit River through CSO reductions and in-system surcharge reductions. The surcharge reductions will be checked in a modeling software and translated to basement backup risk reductions. The City is vulnerable to basement backups due to increased rainfall intensity and the limited capacity of the combined system pipe network. The project will be led by DWSD and closely coordinated with GLWA.