


February 22, 2024

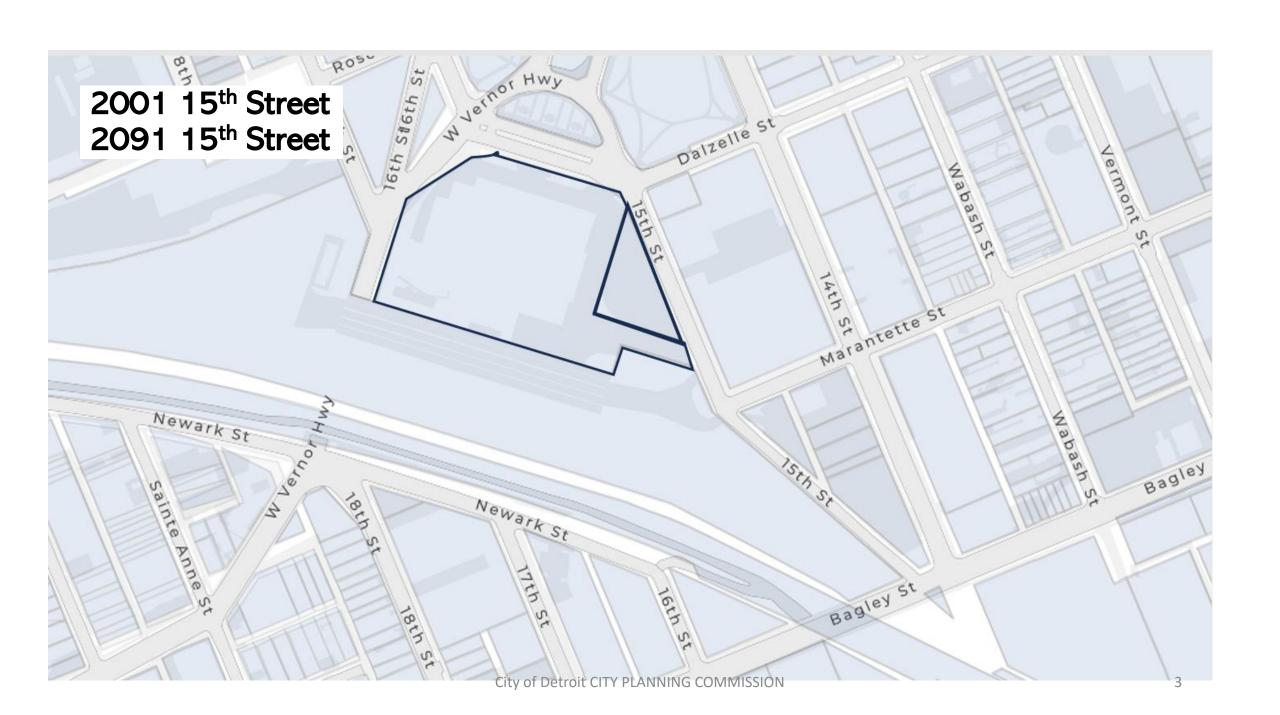
City Planning Commission

Rezoning Michigan Central Station Proposal










Specific Land Use History

- 1968 ZO: "Passenger transportation terminal" first added to code
 - Permitted by-right in the PCA district
 - Likely to reflect the second downtown Greyhound Bus Terminal (PCA)
- 2005 Clarion ZO: added Use Categories to group related uses
- Use Category: "Aviation and surface transportation facilities" created to group transportation uses

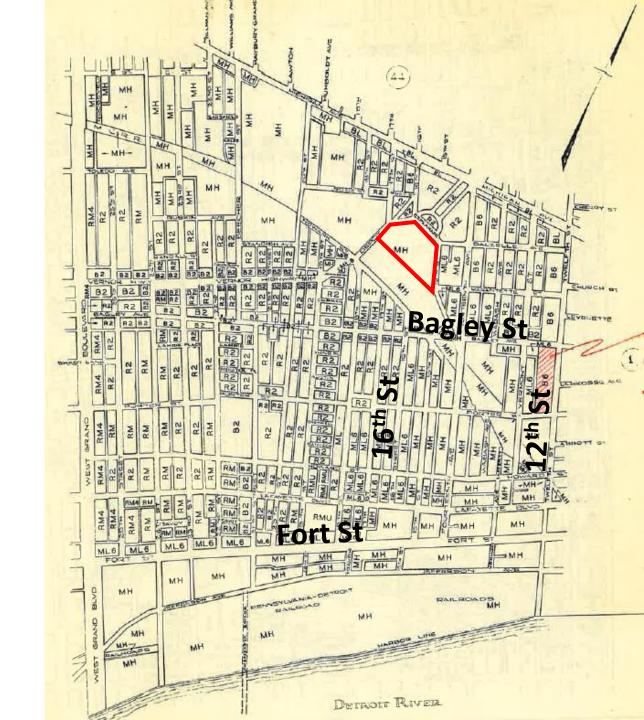


Sec. 61-12-71 (2005)	Business		Industrial				Special		
Specific Land Use	B5	B6	M1	M2	M3	M4	PCA	TM	SD2
Passenger transportation terminal	R	С	R	R	R	R	С	R	С

- R = By-Right Use
- C = Conditional Use

Zoning Map History

- M4 zoning in Corktown and Hubbard Richard dates to the city's first ZO adopted in 1940
 - Established Zoning District Maps Index
- Prior to 1968, "M4" was called "MH"
- 1940 Zoning Map 42: MH generally followed
 MCS RR tracks on an arc towards the river
- South of Bagley St, MH zoning expands
- South of Fort St, MH zoning covers riverfront



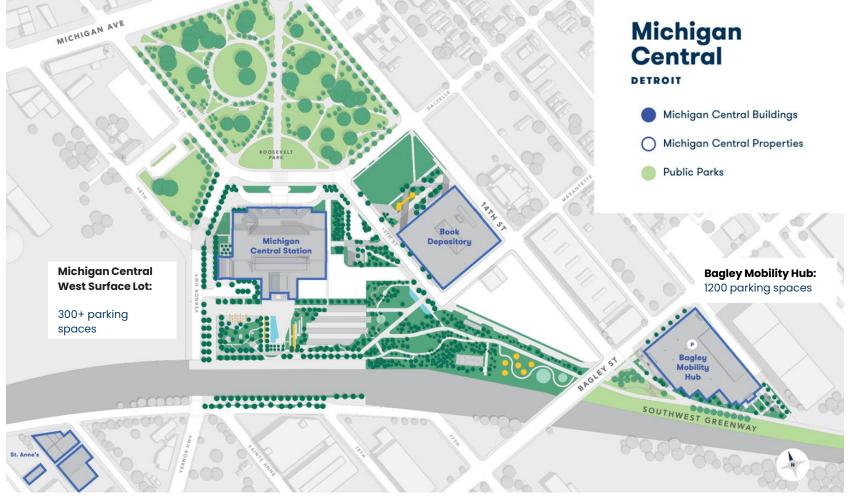
What to expect from this session

- Rezoning proposal overview
- Parking plan
- Community engagement

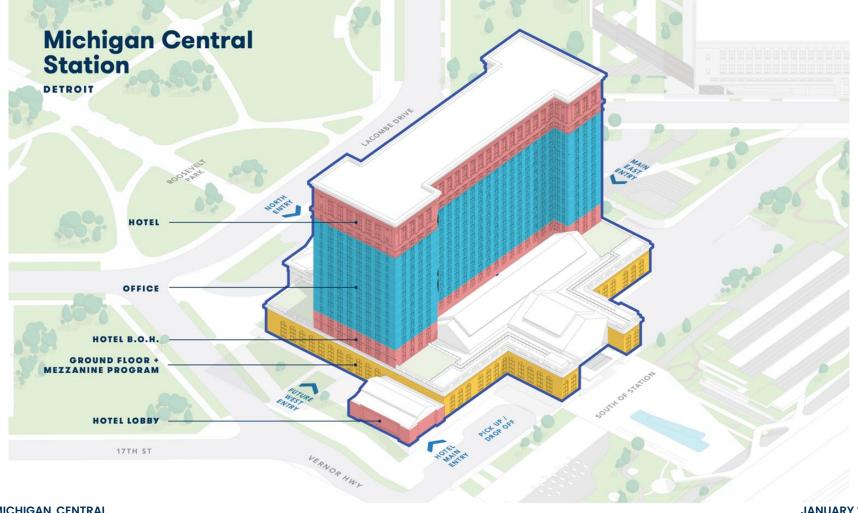




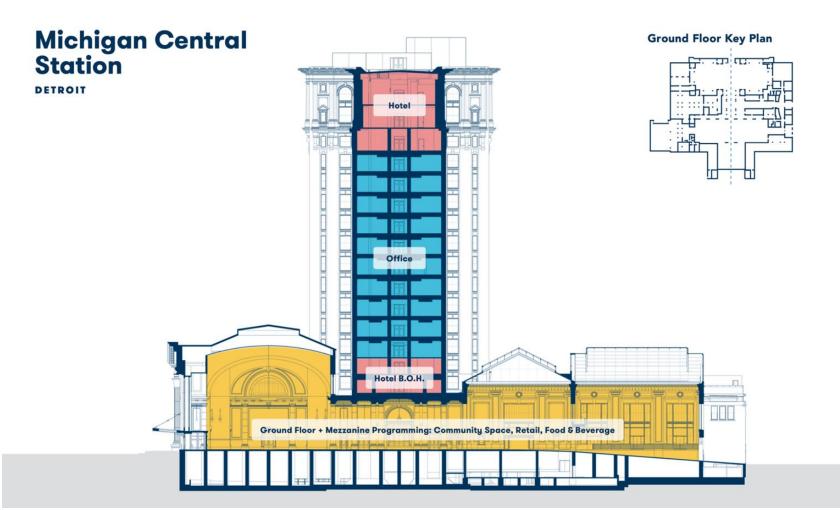
MICHIGAN CENTRAL JANUARY 2024



MICHIGAN CENTRAL JANUARY 2024



MICHIGAN CENTRAL **JANUARY 2024**



MICHIGAN CENTRAL JANUARY 2024

Community Engagement



Office Hours: March 19, April 16



Release Date: May 14, 2024



Next Community Meeting: May 2024



Thank you!

