# **GRAND RIVER / NORTHWEST Neighborhood Framework**

Community Meeting: Implementation Launch













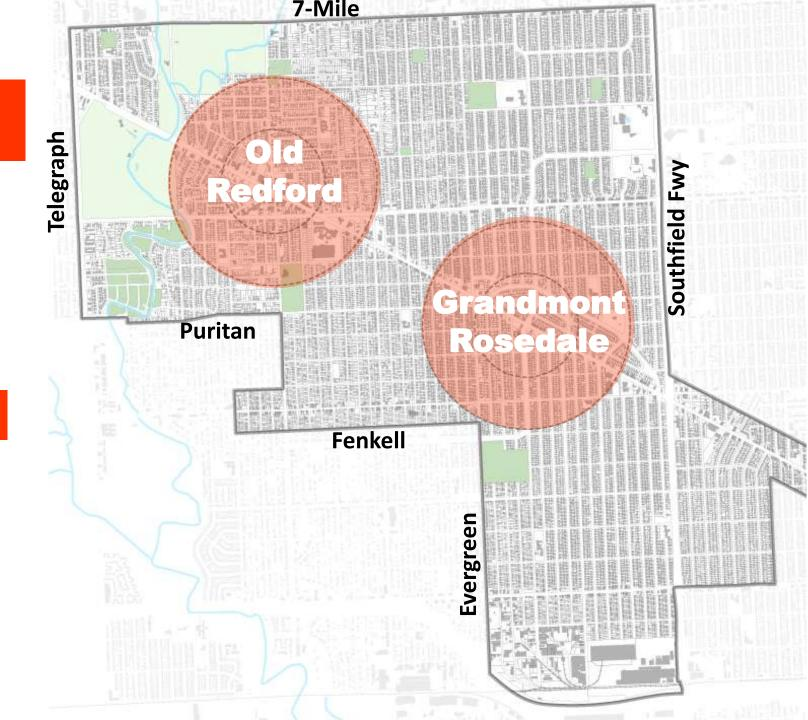






# GRAND RIVER NORTHWEST Planning Area

17+ Neighborhoods
38,000+ Residents
15,000 + Households
1,000 + Businesses









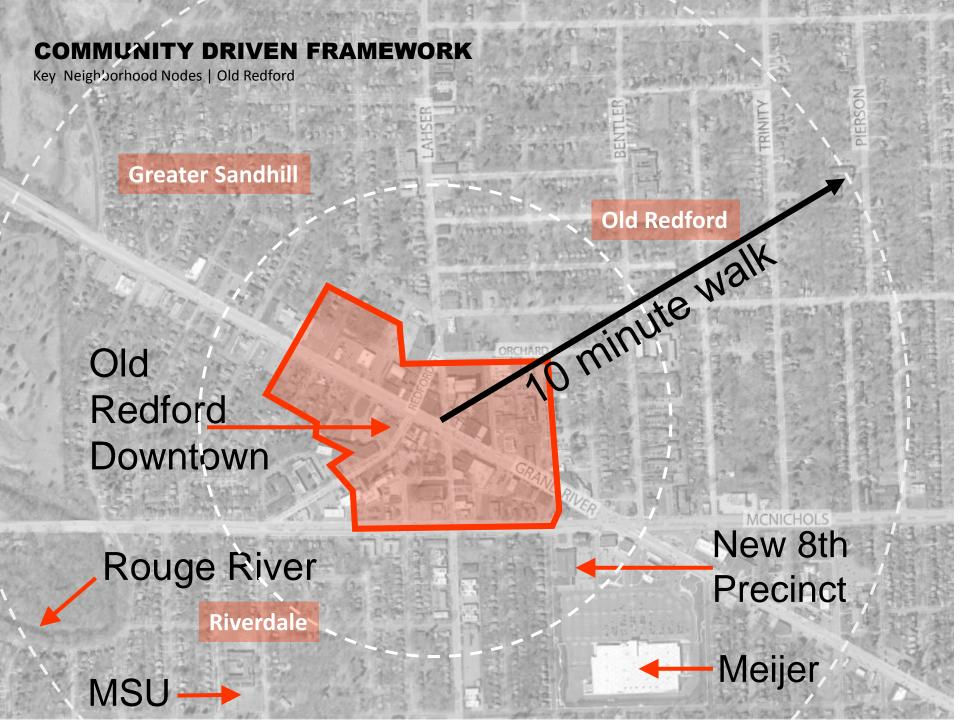




# BUILDING Strength on Strength What we found:



- 1. Dedicated Entrepreneurs, Small Business Owners
- 2. Intact Town Center & Traditional Main Street
- 3. Strong Neighborhoods of Single Family Housing
- 4. Extensive Inventory of Historic Buildings for rehab
- 5. Arts & Culture Community Identity
- 6. Strong Local Organizations & Civic Leadership

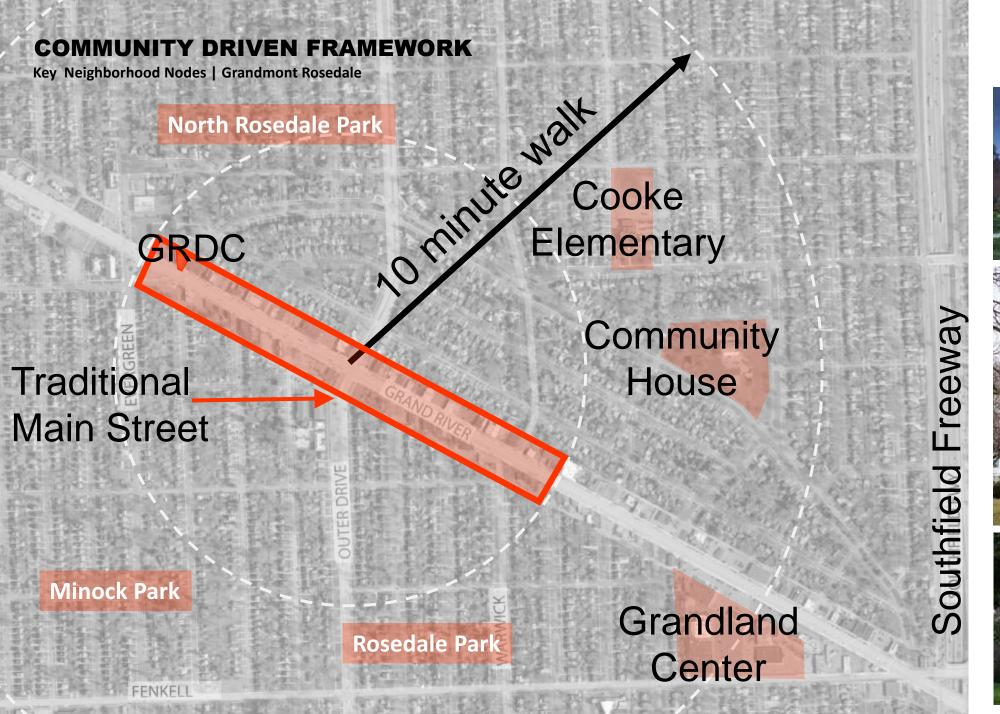


#### **OLD REDFORD**









### GRANDMONT ROSEDALE







#### **PLANNING WITH NEIGHBORHOODS**



#### **STRATEGY #1: SMALL BUSINESS**

Support local business and reactivate vacant buildings to build density

#### STRATEGY #2: STREETSCAPE & PUBLIC SPACES

Provide safe, well, walkable streets to support local business

#### STRATEGY #3: HOUSING

Support neighborhood stabilization and create new housing opportunities

#### **STRATEGY #4: PARKS & GREENWAYS**

Beautify & Activate vacant land to provide access to nature & open space

### Strategy # 1: Small Business

Support local business and reactivate vacant buildings to build density





#### **STRATEGY #1: SMALL BUSINESS**

DEGC Small Business Support Motor City Match & Restore













Platform "Obama Building" Redevelopment







#### STRATEGY #2: STREETSCAPE & PUBLIC SPACES

# Provide safe, well-lit, walkable streets to support local business











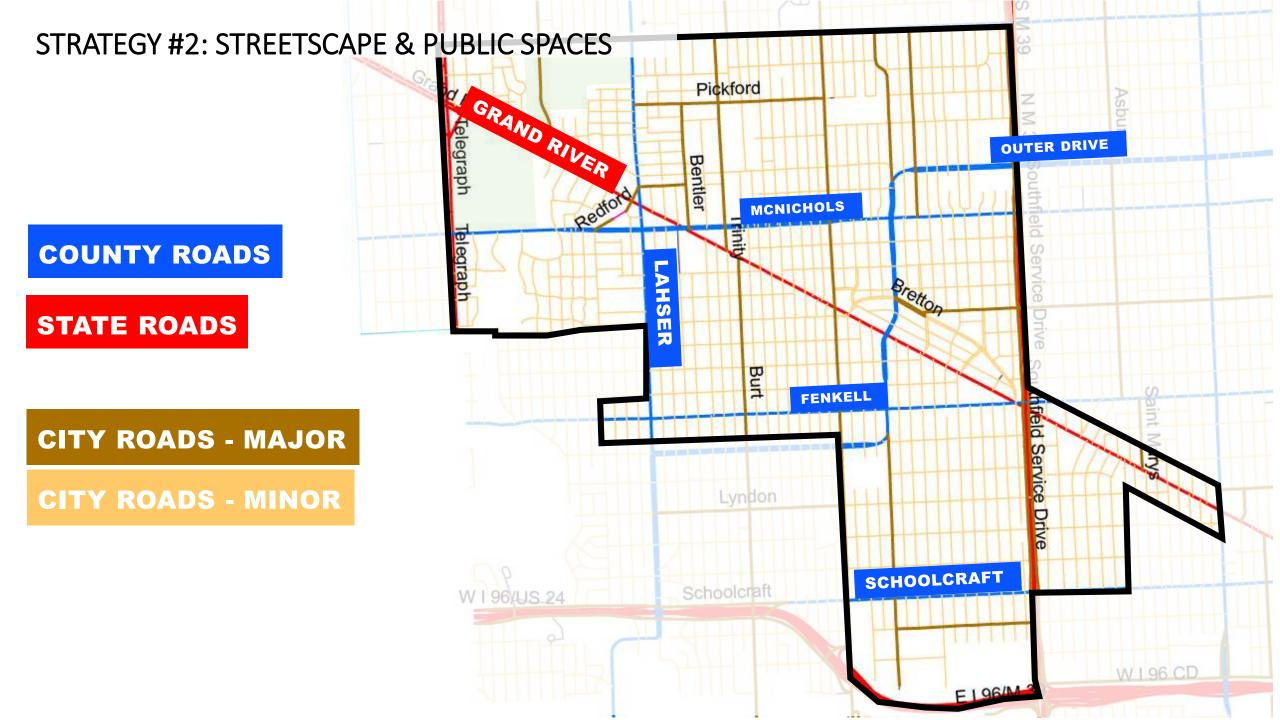
## STRATEGY #2: STREETSCAPE & PUBLIC SPACES Re-alignment of Plainview / Puritan St at Grand River













### GRAND RIVER AVENUE

- Create a signature pedestrian environment to strengthen retail and support café seating
- Slow traffic to posted speeds
- Improve safety for crossing Grand River
- Improve experience for bus, bicycle and pedestrian users





#### **Streetscape Improvements**

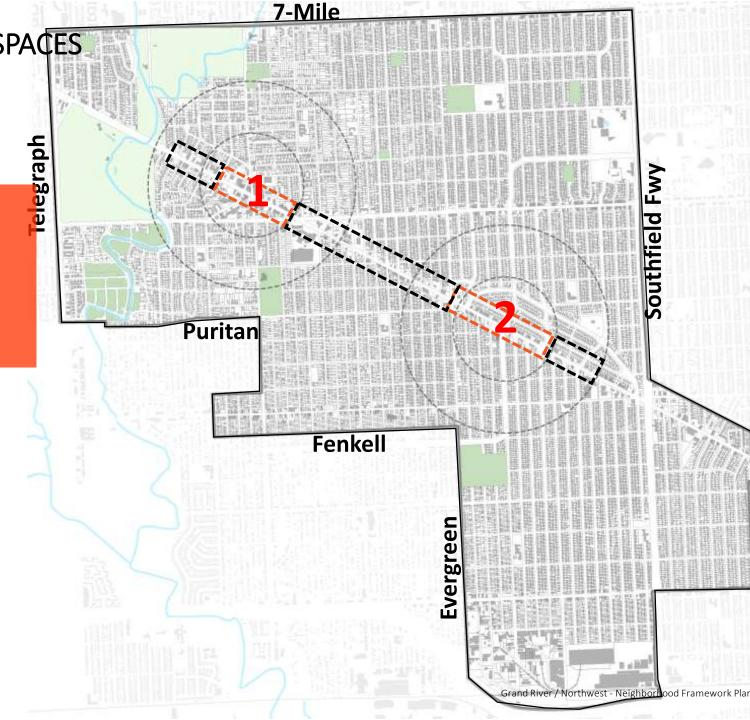
- Street Trees
- Pedestrian Lighting
- Neighborhood Banners
- Bus Shelters & Bike Racks
- Benches & Trash Cans
- Improved Striping: bike lanes, parking stalls, & crosswalks
- Bumpouts & reduced crossing distance
- Explore "Gateway Signage"
- ADA Intersections



STRATEGY #2: STREETSCAPE & PUBLIC SPACES

# GRAND RIVER TRAFFIC STUDY STARTING IN SPRING

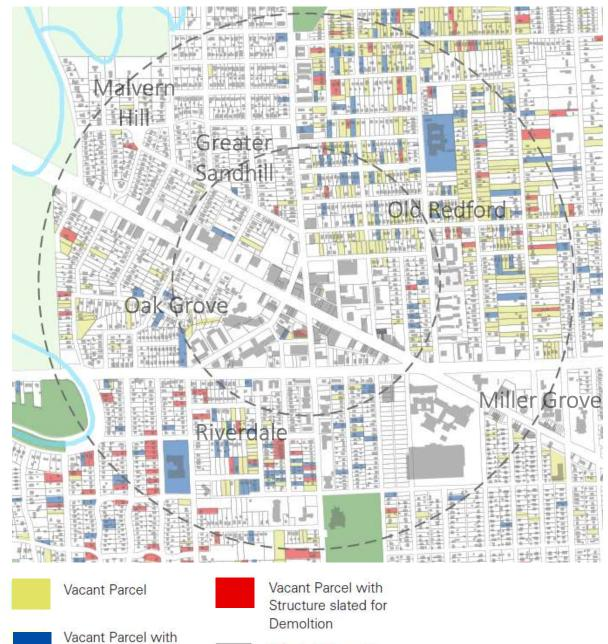
- 1 Old Redford Cooley to McNichols: 0.4 Miles (2112LFt)
- 2 Grandmont Rosedale Evergreen to Warwick: 0.5 Miles (2640 LFt)



## **STRATEGY #3: HOUSING**

# Support neighborhood stabilization and create new housing opportunities

### **Old Redford**

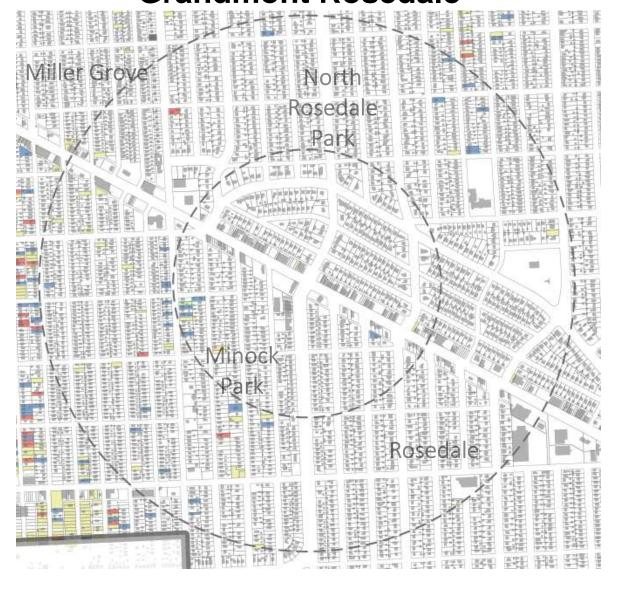


Privately Owned

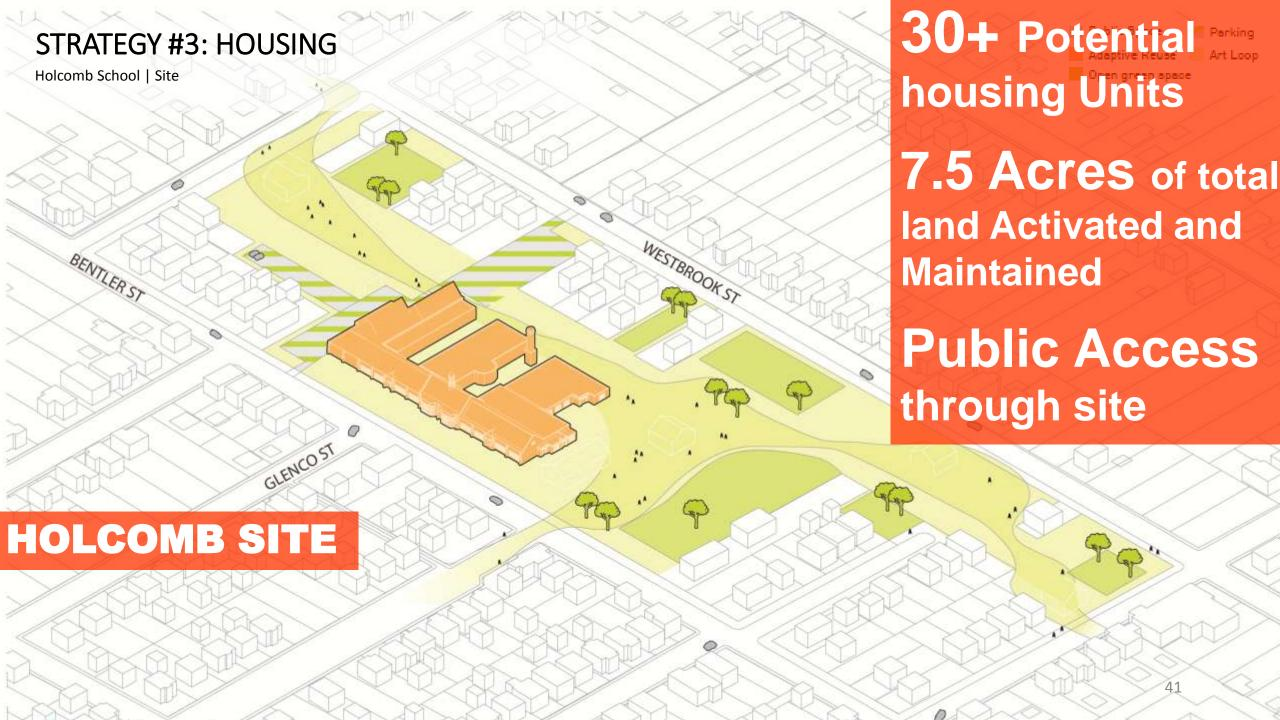
Parcel

Structure

#### **Grandmont Rosedale**







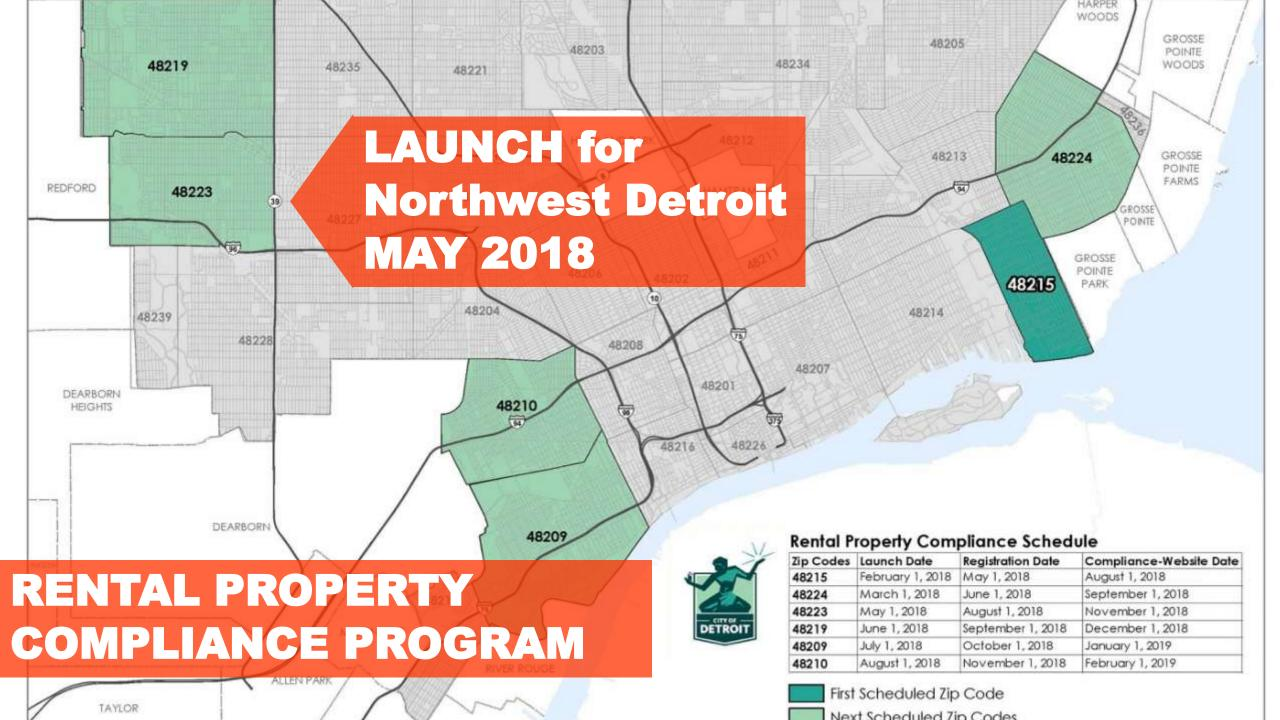












### **STRATEGY #4: PARKS & GREENWAYS**

# Beautify & activate vacant land to provide access to nature & open space















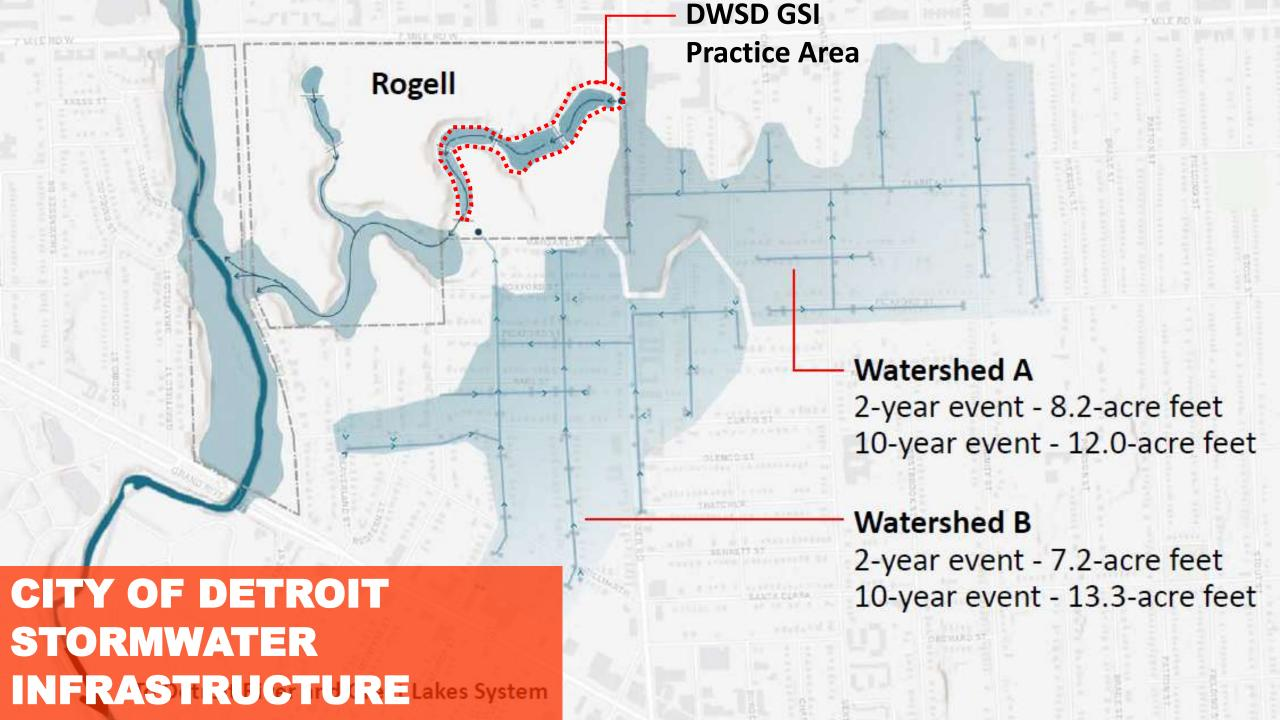




























# What's Coming

### **SMALL BUSINESS**

- Motor City Match Round 13 Open June 1<sup>st</sup> July 1<sup>st</sup>
- Motor City Re-Store Round 5 Open June 1<sup>st</sup> July 2<sup>nd</sup>
- Old Redford City Buildings for Sale Summer 2018
- Platform Retail Site Plan Review Summer 2018

### STREETSCAPE & PUBLIC SPACE

- GRANDparklet & Shop Small Event May 12<sup>th</sup> 2018
- Redford Festival Street Design Summer 2018
- Grand River Traffic Study Findings in Late Summer

#### HOUSING

- Holcomb Rehab Request for Proposals RELEASED
- Holcomb Developer Selection May 2018
- Old Redford Own-it-now 13 Houses on Market May 7th
- Old Redford Auction 2 Open Houses May 5<sup>th</sup>

### **PARKS & GREENWAYS**

- Rogell Golf Course Acquisition July 2018
- Arts Loop & Rogell Open Space Design Summer 2018
- Rogell Green Stormwater Project Construction 2019

